STATUTORY INSTRUMENTS SUPPLEMENT No. 27

27th October, 2006

STATUTORY INSTRUMENTS SUPPLEMENT

to The Uganda Gazette No. 64 Volume XCVIX dated 27th October, 2006 Printed by UPPC, Entebbe, by Order of the Government.

S T A T U T O R Y I N S T R U M E N T S

2006 No. 58.

THE CIVIL AVIATION (RULES OF THE AIR AND AIR TRAFFIC CONTROL) REGULATIONS, 2006

ARRANGEMENT OF REGULATIONS

PART I—PRELIMINARY

Regulation

- 1. Title and commencement.
- 2. Interpretation.

PART II—GENERAL RULES.

Protection of Persons and Property.

- 3. Compliance with the rules of the air and air traffic control.
- 4. Negligent or reckless operation of aircraft.
- 5. Low flying.
- 6. Formation flights.
- 7. Unmanned free balloons.
- 8. Acrobatic flight.
- 9. Right-hand traffic rule.
- 10. Prohibited areas and restricted areas.
- 11. Flights over game parks, game reserves and national parks.
- 12. Cruising levels.
- 13. Dropping, spraying, towing and parachute descents.
- 14. Proximity to other aircraft.
- 15. Right-of-way rules: air operations.
- 16. Right of way rules: ground operations.

Regulation

- 17. Right-of-way rules: water operations.
- 18. Lights to be displayed by aircraft.
- 19. Failure of lights by night.
- 20. Conditions for lights to be displayed by an aircraft.
- 21. Balloons, kites, airships, gliders and parascending parachutes.
- 22. Captive balloons and kites.
- 23. Airships.
- 24. Anti collision light.
- 25. Simulated instrument flight conditions.
- 26. Practice instrument approaches.
- 27. Aerodromes not having air traffic control units.
- 28. Aerodromes having air traffic control units.
- 29. Operations on or in the vicinity of a controlled aerodrome.
- 30. Access to and movement in the manoeuvring Area.

Flight plans

- 31. Pre-flight action.
- 32. Flight plan.
- 33. Submission of a flight plan.
- 34. Contents of a flight plan.
- 35. Changes to a flight plan.
- 36. Closing a flight plan.

Signals

- 37. Universal aviation signals.
- 38. Distress signals.
- 39. Urgency signals.
- 40. Aircraft interception and interception signals.
- 41. Visual signals to warn an unauthorised aircraft entering notified airspace.
- 42. Signals for aerodrome traffic.
- 43. Marshalling signals: signalman to a pilot.
- 44. Marshalling signals: pilot to a signalman.
- 45. Time.

Air traffic control service.

- 46. Air traffic control clearances.
- 47. Potential reclearance in flight.
- 48. Adherence to air traffic control clearances.
- 49. Route to be flown.
- 50. Air traffic control clearance inadvertent changes.
- 51. ATC clearance: intended changes.
- 52. Position reports.
- 53. ATC clearances for VFR flights.
- 54. VFR flight within designated areas.
- 55. Weather deterioration below VMC.
- 56. Operation under IFR in controlled airspace malfunction reports.
- 57. Communications.
- 58. Communication failure: air-to- ground.
- 59. Communication failure: ground-to-air.

Unlawful interference and interception of aircraft.

- 60. Unlawful interference.
- 61. Interception of civil aircraft.

GENERAL RULES—Miscellaneous.

- 62. Reporting of hazardous conditions.
- 63. Altimeter settings.
- 64. Classification of airspace.
- 65. Authority of PIC of an aircraft.
- 66. Weather limitations for visual flight rules flights.
- 67. Flight in class A airspace.
- 68. Co-ordination of activities potentially hazardous to civil aircraft.

PART III—VISUAL FLIGHT RULES.

- 69. Visual meteorological conditions.
- 70. Visual flight rules within a control zone.
- 71. Minimum safe visual flight rules altitudes.
- 72. Choice of visual flight rules or instrument flight rules.

Regulation

- 73. Visual flight rules outside and within controlled airspace.
- 74. Changing from visual flight rules to instrument flight rules.

PART IV—INSTRUMENT FLIGHT RULES.

- 75. Aircraft equipment.
- 76. Instrument flight rules flights in controlled airspace.
- 77. Instrument flight rules flights outside controlled airspace.
- 78. Minimum flight altitudes for Instrument flight rules operations.
- 79. Change from instrument flight rules flight to visual flight rules flight.

PART V—GENERAL.

- 80. Problematic use of psychoactive substances.
- 81. Reports of violation.
- 82. Enforcement of directions.
- 83. Extra-territorial application of Regulations.

PART VI—OFFENCES AND PENALTIES.

- 84. Contravention of Regulations.
- 85. Offences and penalties.

PART VII—TRANSITION AND SAVINGS.

86. Transition and savings.

SCHEDULE—Penalties

STATUTORY INSTRUMENTS

2006 No. 58.

The Civil Aviation (Rules of the Air and Air Traffic Control) Regulations, 2006.

Under Sections 34(2) and 61 of the Civil Aviation Authority Act, Cap 354)

IN EXERCISE of the powers conferred upon the Minister by sections 34(2) and 61 of the Civil Aviation Authority Act and on the recommendation of the Civil Aviation Authority, these Regulations are made this 27th day of October, 2006.

PART I—PRELIMINARY

1. These Regulations may be cited as the Civil Aviation Title and (Rules of the Air and Air Traffic Control) Regulations, 2006 commenceand shall come into force on the 1st day of January, 2008.

2. In these Regulations, unless the context otherwise Interrequires-

pretation

- "acrobatic flight" means manoeuvres intentionally performed by an aircraft involving an abrupt change in its attitude, an abnormal attitude or an abnormal variation in speed;
- "advisory airspace" means an airspace of defined dimensions or designated route, within which air traffic advisory service is available;
- "aerodrome" means a defined area on land or water (including any buildings, installations and equipment) used or intended to be used either wholly or in part for the arrival, departure and surface movement of aircraft;

- "aerodrome control tower" means a unit established to provide air traffic control service to aerodrome traffic;
- "aerodrome traffic" means all traffic on the manoeuvring area of an aerodrome and all aircraft flying in the vicinity of an aerodrome;
- "aerodrome traffic zone" means an airspace of defined dimensions established around an aerodrome for the protection of aerodrome traffic:
- "Aeronautical Information Publication (AIP)" means a publication issued by or with the authority of a State and containing aeronautical information of a lasting character essential to air navigation;
- "aeronautical mobile service" means a mobile service between aeronautical stations and aircraft stations or between aircraft stations, in which survival craft stations may participate;
- "aeronautical station" means a land station in the aeronautical mobile service which in certain instances, may be located, for example, on board a ship or on a platform at sea;
- "aeroplane" means a power-driven heavier-than-air aircraft, deriving its lift in flight chiefly from aerodynamic reactions on surfaces which remain fixed under given conditions of flight;
- "airborne collision avoidance system (ACAS)" means an aircraft system based on SSR transponder signals which operates independently of ground based equipment to provide advice to the pilot on potential conflicting aircraft that are equipped with SSR transponders;

- "aircraft" means a machine that derives support in the atmosphere from the reactions of the air, other than the reactions of the air against the earth's surface;
- "air traffic" means all aircraft in flight or operating on the manoeuvring area of an aerodrome;
- "air traffic advisory service" means a service provided within advisory airspace to ensure separation, in so far as practical, between aircraft which are operating on IFR flight plans;
- "air traffic control clearance" means authorisation for an aircraft to proceed under conditions specified by an air traffic control unit;
- "air traffic control service" means a service provided for the purpose of preventing collisions between aircraft; and on manoeuvring area between aircraft and obstructions; and expediting and maintaining an orderly flow of air traffic;
- "air traffic control unit" means an area control centre, approach control unit or aerodrome control tower;
- "air traffic service" means a flight information service, alerting service, air traffic advisory service, or air traffic control service;
- "air traffic services airspaces" means airspaces of defined dimensions, alphabetically designated, within which specific types of flights may operate and for which air traffic services and rules of operation are specified;
- "air traffic services reporting office" means a unit established for the purpose of receiving reports concerning air traffic services and flight plans submitted before departure;

- "air traffic services unit (ATSU)" means a generic term meaning variously, air traffic control unit, flight information centre or air traffic services reporting office;
- "airway" means a control area or portion thereof established in the form of a corridor;
- "alerting service" means a service provided to notify appropriate organizations regarding aircraft in need of search and rescue aid, and assist such organizations as required;
- "alternate aerodrome" means an aerodrome to which an aircraft may proceed when it becomes either impossible or inadvisable to proceed to or to land at the aerodrome of intended landing; alternate aerodrome includes the following—
 - (a) take-off alternate: an alternate aerodrome at which an aircraft can land should this become necessary shortly after take-off and it is not possible to use the aerodrome of departure;
 - (b) en-route alternate: an aerodrome at which an aircraft would be able to land after experiencing an abnormal or emergency condition while en route;
 - (c) ETOPS en-route alternate: a suitable and appropriate alternate aerodrome at which an aeroplane would be able to land after experiencing an engine shutdown or other abnormal or emergency condition while en route in an ETOPS operation;
 - (d) destination alternate: an alternate aerodrome to which an aircraft may proceed should it become either impossible or inadvisable to land at the aerodrome of intended landing;

- "altitude" means the vertical distance of a level, a point or an object considered as a point, measured from mean sea level (MSL);
- "anti-collision light" means a flashing red or flashing white light showing in all directions for the purpose of enabling the aircraft to be more readily detected by a pilot of distant aircraft;
- "approach control service" means an air traffic control service for arriving or departing controlled flights;
- "approach control unit" means a unit established to provide air traffic control service to controlled flights arriving at or departing from, one or more aerodromes;
- "appropriate ATS authority" means the relevant authority designated by the State responsible for providing air traffic services in the airspace concerned;
- "appropriate authority" means—
 - (a) regarding flight over the high seas, the relevant authority of the State of Registry;
 - (b) regarding flight other than over the high seas, the relevant authority of the State having sovereignty over the territory being overflown;
- "apron" means a defined area on a land aerodrome, intended to accommodate aircraft for purposes of loading or unloading passengers, mail or cargo, fuelling, parking or maintenance;
- "area control centre" means a unit established to provide air traffic control service to controlled flights in control areas under its jurisdiction;

- "area control service" means air traffic control service for controlled flights in control areas;
- "ATS route" means a specified route designed for channeling the flow of traffic as necessary for the provision of air traffic services;
- "Authority" means the Civil Aviation Authority established under section 3 of the Civil Aviation Authority Act;
- "automatic dependent surveillance (ADS)" means a surveillance technique in which aircraft automatically provide, via a data link, data derived from on-board navigation and positionfixing systems, including aircraft identification, four dimensional position and additional data as appropriate;
- "ceiling" means the height above the ground or water of the base of the lowest layer of cloud below 6,000 metres (20 000 feet) covering more than half the sky;
- "changeover point" means the point at which an aircraft navigating on an ATS route segment defined by reference to very high frequency omnidirectional radio ranges is expected to transfer its primary navigational reference from the facility behind the aircraft to the next facility ahead of the aircraft;
- "clearance limit" means the point to which an aircraft is granted an air traffic control clearance;
- "competent authority" means in relation to Uganda, the Authority and in relation to any other state, the authority responsible under the law of that state for promoting the safety of civil aviation;

- "control area" means a controlled airspace extending upwards from a specified limit above the earth;
- "controlled aerodrome" means an aerodrome at which air traffic control service is provided to aerodrome traffic;
- "controlled airspace" means an airspace of defined dimensions within which air traffic control service is provided in accordance with the airspace classification; controlled airspace is a generic term which covers ATS airspace classes A, B, C, D and E as described in these Regulations;
- "controlled flight" means a flight which is subject to an air traffic control clearance;
- "control zone" means a controlled airspace extending upwards from the surface of the earth to a specified upper limit;
- "cruising level" means a level maintained during a significant portion of a flight;
- "current flight plan" means a flight plan, including changes, if any, brought about by subsequent clearances;
- "danger area" means an airspace of defined dimensions within which activities dangerous to the flight of aircraft may exist at specified times;
- "data link communications" means a form of communication intended for the exchange of messages via a data link;
- "estimated off-block time" means the estimated time at which an aircraft will commence movement associated with departure;

- "estimated time of arrival" means, for instrument flight rules (IFR) flights, the time at which it is estimated that the aircraft will arrive over that designated point, defined by reference to navigation aids, from which it is intended that an instrument approach procedure will be commenced, or, if no navigation aid is associated with the aerodrome, the time at which the aircraft will arrive over the aerodrome; for visual flight rules (VFR) flights, the time at which it is estimated that the aircraft will arrive over the aerodrome;
- "expected approach time" means the time at which ATC expects that an arriving aircraft, following a delay, will leave the holding fix to complete its approach for a landing;
- "filed flight plan" means the flight plan as filed with an ATS unit by the pilot or a designated representative, without any subsequent changes;
- "flight" means in the case of—
 - (a) an aeroplane or glider, from the moment it first moves for the purpose of taking off until the moment when it next comes to rest after landing;
 - (b) an airship or free balloon, from the moment when it first becomes detached from the surface until the moment when it next becomes attached thereto or comes to rest thereon;
- "flight information centre" means a unit established to provide flight information service and alerting service;
- "flight information region" means an airspace of defined dimensions within which flight information service and alerting service are provided;

- "flight information service" means a service provided for the purpose of giving advice and information useful for the safe and efficient conduct of flights;
- "flight level" means a surface of constant atmospheric pressure which is related to a specific pressure datum, 1013.2 hectopascals (hPa), and is separated from other such surfaces by specific pressure intervals;
- "flight plan" means specified information provided to air traffic service units, relative to an intended flight or portion of a flight of an aircraft;
- "flight visibility" means the visibility forward from the cockpit of an aircraft in flight;
- "glider" means a non-power-driven heavier-than-air aircraft, deriving its lift in flight chiefly from aerodynamic reactions on surfaces, which remain fixed under given conditions of flight;
- "ground visibility" means the visibility at an aerodrome, as reported by an accredited observer;
- "heading" means the direction in which the longitudinal axis of an aircraft is pointed, usually expressed in degrees from North (true, magnetic, compass or grid);
- "heavier-than-air aircraft" means an aircraft deriving its lift in flight chiefly from aerodynamic forces;
- "height" means the vertical distance of a level, a point or an object considered as a point, measured from a specified datum;

- "helicopter" means a heavier-than-air aircraft supported in flight chiefly by the reactions of the air on one or more power-driven rotors on substantially vertical axis;
- "IFR" means the symbol used to designate the instrument flight rules;
- "IFR flight" means a flight conducted in accordance with the instrument flight rules;
- "instrument approach procedure" means a series of pre-determined manoeuvres by reference to flight instruments, with specified protection from obstacles from the initial approach fix, or where applicable, from the beginning of a defined arrival route to a point from which a landing can be completed and thereafter, if a landing is not completed, to a position at which holding or enroute obstacle clearance criteria apply; instrument approach procedures are classified as follows—
 - (a) non-precision approach (NPA) procedure an instrument approach procedure which utilizes lateral guidance but does not utilize vertical guidance;
 - (b) approach procedure with vertical guidance (APV) - an instrument approach procedure which utilizes lateral and vertical guidance but does not meet the requirements established for precision approach and landing operations;
 - (c) precision approach (PA) procedure an instrument approach procedure using precision lateral and vertical guidance with minima as determined by the category of operation;

- (d) "instrument meteorological conditions (IMC)" means meteorological conditions expressed in terms of visibility, distance from cloud, and ceiling, less than the minima specified for visual meteorological conditions:
- "landing area" means that part of a movement area intended for the landing or take-off of aircraft;
- "level" means a generic term relating to the vertical position of an aircraft in flight and meaning variously, height, altitude or flight level;
- "manoeuvring area" means that part of an aerodrome to be used for the take-off, landing and taxiing of aircraft, excluding aprons;
- "movement area" means that part of an aerodrome to be used for the take-off, landing and taxiing of aircraft, consisting of the manoeuvring area and the apron(s);
- "night" means the time between 15 minutes after sunset and 15 minutes before sunrise, sunrise and sunset being determined at surface level, and includes any time between sunset and sunrise when an unlighted aircraft or other unlighted prominent object cannot clearly be seen at a distance of 4,572 metres;
- "overtaking aircraft" means an aircraft that approaches another from the rear on a line forming an angle of less than 70 degrees with the plane of symmetry of the latter, so that it is in such a position with reference to the other aircraft that at night it should be unable to see either of the aircraft's left (port) or right (starboard) navigation lights;

- "parascending parachute" means a parachute which is towed by cable in such a manner as to cause it to ascend;
- "pilot-in-command (PIC)" means the pilot designated by the operator or in the case of general aviation, the owner as being in command and charge with the safe conduct of a flight;
- "pressure-altitude" means an atmospheric pressure expressed in terms of altitude which corresponds to that pressure in the standard atmosphere;
- "prohibited area" means an airspace of defined dimensions, above the land areas or territorial waters of a State, within which the flight of aircraft is prohibited;
- "radiotelephony" means a form of radio communication primarily intended for the exchange of information in the form of speech;
- "repetitive flight plan (RPL)" means a flight plan related to a series of frequently recurring, regularly operated individual flights with identical basic features, submitted by an operator for retention and repetitive use by ATS units;
- "reporting point" means a specified geographical location in relation to which the position of an aircraft can be reported;
- "restricted area" means an airspace of defined dimensions, above the land areas or territorial waters of a State, within which the flight of an aircraft is restricted in accordance with certain specified conditions;

- "runway" means a defined rectangular area on a land aerodrome prepared for the landing and take-off of aircraft;
- "runway-holding position" means a designated position intended to protect—
 - (a) a runway;
 - (b) an obstacle limitation surface; or
 - (c) an instrument landing system or microwave landing system critical area or sensitive area at which taxiing aircraft and vehicles shall stop and hold, unless otherwise authorized by the aerodrome control tower;
- "safety-sensitive personnel" means persons who might endanger aviation safety if they perform their duties and functions improperly including, but not limited to, crew members, aircraft maintenance personnel and air traffic controllers:
- "simulated instrument flight" means a flight during which mechanical or optical devices are used in order to reduce the field of vision or the range of visibility from the cockpit of the aircraft;
- "signal area" means an area on an aerodrome used for the display of ground signals;
- "special VFR" means a controlled VFR traffic authorized by air traffic control to operate within the control zone under meteorological conditions below the VMC or at night;
- "secondary surveillance radar (SSR)" means a surveillance radar system which uses interrogators and transponders;

- "taxiing" means movement of an aircraft on the surface of an aerodrome under its own power, excluding take-off and landing;
- "taxiway" means a defined path on a land aerodrome established for the taxiing of aircraft and intended to provide a link between one part of the aerodrome and another, including—
 - (a) aircraft stand taxilane a portion of an apron designated as a taxiway and intended to provide access to aircraft stands only;
 - (b) apron taxiway a portion of a taxiway system located on an apron and intended to provide a through taxi route across the apron;
 - (c) rapid exit taxiway a taxiway connected to a runway at an acute angle and designed to allow landing aeroplanes to turn off at higher speeds than are achieved on other exit taxiways thereby minimizing runway occupancy times;
- "total estimated elapsed time" means, for IFR flights, the estimated time required from take-off to arrive over that designated point, defined by reference to navigation aids, from which it is intended that an instrument approach procedure will be commenced or, if no navigation aid is associated with the destination aerodrome, to arrive over the destination aerodrome; for VFR flights, the estimated time required from take-off to arrive over the destination aerodrome;
- "track" means the projection on the earth's surface of the path of an aircraft, the direction of which path at any point is usually expressed in degrees from North (true, magnetic or grid);

- "transition altitude" means the altitude at or below which the vertical position of an aircraft is controlled by reference to altitudes;
- "unmanned free balloon" means a non-power-driven, unmanned, lighter-than-air aircraft in free flight;
- "VFR" means the symbol used to designate the visual flight rules;
- "VFR flight" means a flight conducted in accordance with the visual flight rules;
- "visibility" for aeronautical purposes means the greater of—
 - (a) the greatest distance at which a black object of suitable dimensions, situated near the ground, can be seen and recognized when observed against a bright background;
 - (b) the greatest distance at which lights in the vicinity of 1 000 candelas can be seen and identified against an unlit background;
- "visual meteorological conditions (VMC)" means meteorological conditions expressed in terms of visibility distance from cloud, and ceiling, equal to or better than specified minima.

PART II—GENERAL RULES

3. (1) Every person and every aircraft including State Compliance with the aircraft shall comply with these Regulations.

with the rules of the air and air traffic control

(2) Subject to sub-regulation (3), it shall be an offence traffic to contravene, to permit the contravention of or to fail to comply with these Regulations.

- (3) A pilot in command (PIC) shall be responsible for the operation of the aircraft in accordance with these Regulations, except that he or she may depart from them in the interest of safety to the extent necessary—
 - (a) to avoid immediate danger or in an emergency situation;
 - (b) to comply with the law of any State other than Uganda within which the aircraft then is.
- (4) If any departure from these Regulations is made for the purpose of avoiding immediate danger or in an emergency situation, the PIC shall cause written particulars of the departure and of the circumstances giving rise to the departure, to be given without delay, and in any case within 10 days thereafter, to the competent authority of the State in whose territory the departure was made with a copy of it to the Authority and the State of the operator, and in the case of Ugandan aircraft the departure was made over the high seas, to the Authority.
- (5) Nothing in these Regulations shall exonerate any person from the consequences of any neglect in the use of lights or signals or of the neglect of any precautions required by ordinary aviation practice or by the special circumstances of the case.
- (6) The Authority may, for the purpose of promoting the safety of aircraft make rules as to special signals and other communications to be made by or on an aircraft, as to the course on which and the height at which an aircraft shall fly and as to any other precautions to be observed in relation to the navigation and control of aircraft which the Authority may consider expedient for the purpose aforesaid and no aircraft shall fly in contravention of any such rules.

Protection of persons and property

4. A person shall not operate an aircraft willfully, negligently or recklessly in a manner so as to endanger life or property.

Negligent or reckless operation of aircraft

5. (1) Subject to sub-regulations (2) and (3)—

Low flying.

- (a) an aircraft, other than a helicopter, shall not fly over any congested area of a city, town or settlement below—
 - (i) such height as would enable the aircraft to alight clear of the area and without danger to persons or property on the surface, in the event of failure of a power unit; or
 - (ii) a height of 1,000 feet above the highest fixed object within 600 metres of the aircraft;

whichever is the higher;

- (b) a helicopter shall not fly below such height as would enable it to alight without danger to persons or property on the surface, in the event of failure of a power unit;
- (c) except with the permission in writing of the Authority and in accordance with any condition therein specified, a helicopter shall not fly over a congested area of a city, town or settlement below a height of 1,000 feet above the highest fixed object within 600 metres of the helicopter;

(d) an aircraft shall not fly—

- (i) over, or within 1,000 metres of any assembly in the open air of more than 1,000 persons assembled for the purpose of witnessing or participating in any organised event, except with the permission in writing of the Authority and in accordance with any conditions therein specified and with the consent in writing of the organizers of the event; or
- (ii) below such height as would enable the aircraft to land clear of the assembly in the event of the failure of a power unit or if such an aircraft is towing a banner the height shall be calculated on the basis that the banner shall not be dropped within 1000 metres of the assembly.
- (e) an aircraft shall not fly less than 500 feet above ground or water.
- (2) Where a person is charged with an offence under these Regulations by reason of a contravention of subregulation(1), it shall be a good defence to prove that the flight of the aircraft over, or within 1,000 metres of the assembly was made at a reasonable height and for a reason not connected with the assembly or with the event which was the occasion for the assembly;
- (3) Sub-regulation 1(d) and (e) shall not apply to an aircraft which is being used for police purposes.
- (4) The provisions of sub-regulation 1(e) shall not apply to an aircraft which is being used for aerial work operations related to agriculture, horticulture, or forest preservation in accordance with the operating provisions of the Civil Aviation (Aerial Work) Regulations.

- (5) Sub-regulation 1 (d) and (e) shall not apply to the flight of an aircraft over or within 1,000 metres of an assembly of persons gathered for the purpose of witnessing an event which consists wholly or principally of an aircraft race contest or an exhibition of flying, if the aircraft is taking part in such a race, contest or exhibition or is engaged in a flight arranged by, or made with the consent in writing of, the organizers of the event, and the races, contest, exhibition or flight is approved by the Authority.
 - (6) Sub-regulation 1(a) shall not apply to—
 - (a) aircraft while it is landing or taking-off in accordance with normal aviation practice;
 - (b) glider while it is hill-soaring.
- (7) Nothing in this regulation shall prohibit any aircraft from—
 - (a) taking off, landing or practising approaches to landing; or
 - (b) flying for the purpose of checking navigational aids or procedures in accordance with normal aviation practice at a licensed or certificated aerodrome in Uganda or at any aerodrome in any other state; or
 - (c) flying in such a manner as may be necessary for the purpose of saving life,

provided that in the case of practising approaches to landing, such practising is confined to the airspace customarily used by aircraft when landing or taking off in accordance with normal aviation practice at the aerodrome concerned.

(8) This regulation shall not apply to any captive balloon or kite.

Formation flights.

- **6.** A person shall not fly an aircraft in a formation flight except by pre-arrangement among the pilots in command (PICs) of the aircraft taking part in the flight and, for formation flight in controlled airspace, in accordance with the conditions prescribed by the appropriate air traffic services authority, which conditions shall include—
 - (a) the formation operates as a single aircraft with regard to navigation and position reporting;
 - (b) separation between aircraft in the flight shall be the responsibility of the flight leader and the PICs of the other aircraft in the flight and shall include periods of transition when aircraft are manoeuvring to attain their own separation within the formation flight and during join-up and break-away; and
 - (c) a distance not exceeding 1 km (0.5 nm) laterally and longitudinally and 30 m (100 feet) vertically from the flight leader shall be maintained by each aircraft.

Unmanned free balloons.

- 7. (1) An unmanned free balloon shall be operated in such a manner as to minimize hazards to persons, property or other aircraft and in accordance with the conditions specified in this regulation.
 - (2) Unmanned free balloons shall be classified as—
 - (a) light: an unmanned free balloon which carries a pay load of one or more packages with a combined mass of less than 4 kg, unless qualifying as a heavy balloon under this paragraph;
 - (b) medium: an unmanned free balloon which carries a pay load of 2 or more packages with a combined mass of 4 kg or more but less than 6 kg unless qualifying as a heavy balloon under this paragraph;

- (c) heavy: an unmanned free balloon which carries a pay load which—
 - (i) has a combined mass of 6 kg or more; or
 - (ii) includes a package of 3 kg or more; or
 - (iii) includes a package of 2 kg or more with an area density of more than 13 grams per square centimetre; or
 - (iv) uses a rope or other device for suspension of the pay load that requires an impact force of 230 newtons or more to separate the suspended pay load from the balloon and the "area density" referred to in paragraph (c) shall be determined by dividing the total mass in grams of the pay load package by area, in square centimetres, of its smallest surface.
- (3) An unmanned free balloon—
- (a) shall not be operated without the permission of the Authority;
- (b) shall not be operated across the territory of another State without the appropriate authorisation from that other state unless it is a light balloon used exclusively for meteorological purposes which is operated in a manner prescribed by the Authority;
- (c) shall be operated in accordance with conditions specified by the Authority while being flow over Ugandan territory;
- (d) shall be operated in such a manner as to minimize hazards to persons, property or other aircraft;

- (e) shall not be operated in such a manner that the impact of the balloon or any part thereof, including its pay load, with the surface of the earth would create a hazard to persons or property not connected with the operation;
- (f) where equipped with a trailing antenna that requires a force of more than 230 newtons to break it at any point, not to be operated unless the antenna has coloured pennants or streamers that are attached at not more than 15 metre intervals, and the authorisation referred to in paragraph (b) shall be obtained prior to the launching of the balloon if there is a reasonable expectation when planning the operation that the balloon may drift into airspace over the territory of another state, and the authorisation may be obtained for a series of balloon flights or for a particular type of recurring flight such as atmospheric research balloon flights.
- (4) A medium or heavy unmanned free balloon shall not be released in a manner that may cause it to fly lower than 300 m (1,000 feet) over the congested area of cities, towns, or settlements or an open air assembly of persons not associated with the operation.
- (5) A heavy unmanned free balloon shall not be operated—
 - (a) over the high seas without prior co-ordination with the appropriate air traffic services (ATS) authority;
 - (b) without authorisation from the appropriate ATS authority at or through any level below 18,000 m (60,000 feet) pressure altitude at which—

- (i) there are clouds or other obscuring phenomena of more than 4 oktas coverage; or
- (ii) the horizontal visibility is less than 8 km (5 miles);

(c) unless—

- (i) it is equipped with at least 2 pay load flight termination devices or systems, whether automatic or operating independently or each other:
- (ii) in the case of polyethylene zero-pressure balloons at least 2 method systems, devices or combination thereof that function independently of each other are employed for terminating the flight of the balloon services;
- (iii) the balloon envelope is equipped with either a radar reflective device or radar reflective material that will present an echo to surface radar operating in the 200MHz to 2700MHz frequency range or the balloon is equipped with such other devices as shall permit continuous tracking by the operator beyond the range of ground-based radar;
- (d) in an area where ground-based secondary surveillance radar (SSR) equipment is in use, unless it is equipped with an transponder, with altitude reporting capability, which is continuously operating on an assigned code or which can be turned on when necessary by the tracking station;

- (e) below 18,000 m (60,000 feet) pressure-altitude between sunset and sunrise or such other period between sunset and sunrise, corrected to the altitude of operation, as may be prescribed by the appropriate ATS authority unless the balloon and its attachments and pay load, whether or not they become separated during the operation, are lighted;
- (f) below 18,000 m. (60,000 feet) pressure-altitude between sunset and sunrise where it is equipped with a suspension device, other than a highly conspicuous coloured open parachute, more than 15 metres long, unless the suspension device is coloured in alternate bands of highly conspicuous colours or has coloured pennants attached.
- (6) The operator of a heavy unmanned free balloon shall activate the appropriate termination devices required under sub-regulation (4)(c)—
 - (a) when it becomes known that weather conditions are less than those prescribed for the operation;
 - (b) if a malfunction or any other reason makes further operation hazardous to air traffic or to persons or property on the surface; or
 - (c) prior to unauthorized entry into the airspace over another state's territory.
- (7) Early notification of the intended flight of a medium or heavy unmanned free balloon shall be made to the appropriate ATS unit not less than seven days before the date of the intended flight and shall include such of the following information as may be required by the appropriate air traffic l services unit—

- (a) balloon classification and identification;
- (b) balloon flight identification or project code name;
- (c) SSR services code or non-directional radio beacon (NDB) frequency as applicable;
- (d) the operator's name and telephone number;
- (e) launch site;
- (f) estimated time of launch or time of commencement and completion of multiple launches, if multiple launches;
- (g) expected direction of ascent;
- (h) cruising level (pressure altitude);
- (i) the estimated elapsed time to pass 18,000 m (60,000 feet) together with the estimated location;
- (*j*) the estimated date and time of termination of the flight and the planned location of the impact or recovery area;
- (8) In the case of balloons carrying out flights of long duration, as a result of which the date and time of termination of the flight and the location of the impact cannot be forecast with accuracy, the term "long duration" shall be used.
- (9) Where the operation consists of continuous launchings, the time to be included is the estimated time at which the first and last launchings in the series will reach the appropriate level (e.g. 122136Z-130330Z).
- (10) If there is to be more than one location of impact or recovery, each location is to be listed together with the appropriate estimated time of impact, and, where there is to be a series of continuous impacts, the time to be included is the estimated time of the first and last series (e.g.070330Z-072300Z);

- (11) Any changes in the pre-launch information notified in accordance with subregulation (7) shall be forwarded to the air traffic services unit (ATSU) concerned not less than 6 hours before the estimated time of launch or in the case of solar or cosmic disturbances investigations involving a critical time element, not less than 30 minutes before the estimated time of the commencement of the operation.
- (12) Immediately after a medium or heavy unmanned free balloon is launched, the operator shall give the appropriate ATSU the following information—
 - (a) balloon flight identification;
 - (b) launch site;
 - (c) actual time of launch;
 - (d) estimated time at which 18,000 m (60,000 feet) pressure-altitude shall be passed, or the estimated time at which the cruising level shall be reached if at or below 18,000 m (60,000 feet) and the estimated location; or
 - (e) any changes to the information previously given under subregulation (6) (a).
- (13) The operator shall notify the appropriate ATSU immediately it is know that the intended flight of a medium or heavy unmanned free balloon previously notified in accordance with paragraph (6)(a) has been cancelled.
- (14) The operator of a heavy unmanned free balloon—
 - (a) operating at or below 18,000 m (60,000 feet) pressure-altitude shall monitor the flight path of the balloon and forward reports of the balloon's position as requested by the ATSU and unless the ATSU require reports of the balloon's position at more frequent intervals the operator shall record the position every 2 hours;

- (b) operating above 18,000 m (60,000 feet) pressurealtitude shall monitor the flight progress of the balloon and forward a report of the balloon's position as requested by the ATSU and unless the ATSU require reports of the balloon's position at more frequent intervals the operator shall record the position every 24 hours and if the position cannot be recorded in accordance with paragraph (a) or (b) the operator shall immediately notify the appropriate ATSU, which notification shall include the last recorded position and shall thereafter notify the appropriate ATSU when the tracking of the balloon is re-established.
- (15) One hour before the beginning of the planned descent of a heavy unmanned free balloon, the operator shall forward to the appropriate ATSU the following information regarding the balloon—
 - (a) its current geographical position;
 - (b) the current level (pressure-altitude);
 - (c) the forecast time of penetrating of 18,000 m (60.000 feet) pressure-altitude, if applicable; and
 - (d) the forecast time and location of ground impact.
- (16) The operator of a heavy or medium unmanned free balloon shall notify the appropriate ATSU when the operation is ended.
- 8. (1) A person shall not operate an aircraft in acrobatic Acrobatic flight except under conditions prescribed by the Authority and as indicated by relevant information, advice or clearance from the appropriate air traffic services unit (ATSU).

flight

- (2) A person shall not operate an aircraft—
- (a) in acrobatic flight—
 - (i) over any city, town or settlement;
 - (ii) over an open air assembly of persons;
 - (iii) below an altitude of 1,500 feet above the surface; or
 - (iv) when the flight visibility is less than 5 kilometres;
- (b) in manoeuvres exceeding a bank of 60 degrees or pitch of 30 degrees from level flight attitude unless all occupants of the aircraft are wearing parachutes packed by a qualified parachute rigger in the past 12 months.

Right-hand traffic rule

9. A person flying an aircraft within Uganda in sight of the ground and following a road, railway, canal or coastline or any other line of landmarks, shall keep such line of landmarks on his or her left.

Prohibited areas and restricted areas 10. A person shall not operate an aircraft in a prohibited area or a restricted area, the particulars of which have been duly published, except in accordance with the conditions of the restrictions or by permission of the Government of Uganda.

Flights over game parks, game reserves and national parks 11. A person shall not operate an aircraft except for the purpose of take-off or landing below 1500 feet, above ground level when operating the aircraft over game parks, game reserves or national parks.

Cruising levels

12. (1) Cruising levels at which a flight or a portion of a flight is to be conducted shall be in terms of—

- (a) flight levels, for flights at or above the lowest usable flight level or, where applicable, above the transition altitude:
- (b) altitudes, for flights below the lowest usable flight level or where applicable, at or below the transition altitude.
- (2) Subject to sub-regulation (5), in order to comply with instrument flight rules (IFR), an aircraft when in level flight at or above 1,000 feet over land or water within controlled airspace shall be flown at a level appropriate to its magnetic track as specified in regulation 78.
- (3) Subject to sub-regulation (5), in order to comply with IFR, an aircraft when in level flight at or above 1,000 feet over land or water outside controlled airspace shall be flown at a level appropriate to its magnetic track, in accordance with Table 1.
- (4) Except where otherwise indicated in air traffic control clearances or specified by the Authority, visual flight rules (VFR) flights in level cruising flight when operated at or above 1000 ft from the ground or water shall be conducted at a flight level appropriate to its magnetic track in accordance with Table 1.
- (5) The level of flight shall be measured by an altimeter set according to the system notified, or in the case of flight over a state other than Uganda, otherwise published by the competent authority, in relation to the area over which the aircraft is flying.
- (6) An aircraft may be flown in conformity with instructions given by an air traffic control unit or in accordance with notified en-route holding patterns or in accordance with holding procedures notified in relation to an aerodrome.

TABLE 1 —TABLE OF CRUISING LEVELS - NON RVSM AIRSPACE

TRACK											
From 000 Degrees to 179 Degrees***						From 180 Degrees to 359 Degrees					
II	FR Flight	S	VFR Flights			IFR Flights			VFR Flights		
Altitude			Altitude			Altitude			Altitude		
FL	Meters	Feet	FL	rs	Feet	FL	Meters	Feet	FL	Meters	Feet
-90	_	_	_	_	_	0	_	_	_	_	_
10	300	1000	_	_	_	20	600	2000	_	_	_
30	900	3000	35	1050	3500	40	1200	4000	45	1350	4500
50	1500	5000	55	1700	5500	60	1850	6000	65	2000	6500
70	2150	7000	75	2300	7500	50	2450	8000	8	2600	8500
90	2750	9000	95	2900	9500	100	3050	10000	105	3200	10500
110	3350	11000	115	3500	11500	120	3650	12000	125	3800	12500
130	3950	13000	135	4100	13500	140	4250	14000	145	4400	14500
150	4550	15000	155	4700	15500	160	4900	16000	165	5050	16500
170	5200	17000	175	5300	17500	180	5500	18000	185	5650	18500
190	5800	19000	195	950	19500	200	6100	20000	205	6250	20500
210	6400	21000	215	6550	21500	220	6700	22000	225	6850	22500
230	7000	23000	235	7150	23500	240	7300	24000	245	7450	24500
250	7600	25000	255	7750	25500	260	7900	26500	265	8100	26500
270	8250	27000	275	8100	27500	280	8550	28500	285	8700	28500
290	8850	29000	300	9150	30000	310	9450	32000	320	9750	32000
330	10050	33000	340	10350	34000	250	10650	36000	360	10950	36000
370	11300	37000	380	1160	38000	390	11900	40000	400	12200	40000
410	12500	41000	420	12500	42000	430	13100	44000	440	13400	44000
450	13700	45000	460	14000	46000	470	14350	48000	480	14650	48000
490	14950	49000	500	15250	50000	510	15550	51000	520	15850	52000
etc	etc	etc	etc	etc	etc	etc	etc	etc	etc	etc	etc

^{**}Magnetic track or in polar areas at latitudes higher than 70 degrees and within such extensions to those areas as may be prescribed by the appropriate ATS authorities, grid tracks as determined by a network of lines parallel to the Greenwich Meridian superimposed on a polar stereographic chart in which the direction towards the North Pole is employed as the Grid North.

^{***}Except where, on the basis of regional air navigation agreements, from 090 to 269 degrees and from 270 to 089 degrees is prescribed to accommodate predominant traffic directions and appropriate transition procedures to be associated therewith are specified.

13. A person shall not—

Dropping, spraying, towing and parachute descents

- (a) drop any article, substance or spray any substance from the aircraft in flight;
- (b) tow an aircraft or other object; or
- (c) make a parachute descent other than an emergency descent,

except in accordance with conditions prescribed by the Authority and as indicated by relevant information, advice and clearance from the appropriate air traffic services unit.

14. A person shall not operate an aircraft in such Proximity to proximity to other aircraft as to create a collision hazard.

other aircraft.

15. (1) A pilot in command of an aircraft that has the right-of-way shall maintain the aircraft's heading and speed, but nothing in this regulation shall relieve the PIC from the operations responsibility of taking such action, including collision avoidance manoeuvres based on resolution advisories provided by airborne collision avoidance system (ACAS) equipment, as will best avert collision.

Right-ofway rules:

- (2) A pilot operating an aircraft shall maintain vigilance so as to see and avoid other aircraft, and where this regulation gives another aircraft the right-of-way, the pilot shall give way to that aircraft and shall not pass over, under or ahead of it unless well clear and taking into account the effect of aircraft wake turbulence.
- (3) An aircraft in distress has the right-of-way over all other air traffic.
- (4) When two aircraft are converging approximately the same level, the aircraft that has the other on its right shall give way, except as follows—

- (a) power-driven heavier-than-air aircraft shall give way to airships, gliders and balloons;
- (b) airships shall give way to gliders and balloons;
- (c) gliders shall give way to balloons;
- (d) power-driven aircraft shall give way to aircraft which are seen to be towing other aircraft or objects.
- (5) An aircraft towing or refueling other aircraft has the right-of-way over all other engine-driven aircraft, except aircraft in distress.
- (6) Where two aircraft are approaching head-on or nearly so, and there is danger of collision, each pilot shall alter course to the right.
- (7) An aircraft that is being overtaken has the rightof-way and the overtaking aircraft, whether climbing, descending or in horizontal flight, shall keep out of the way of the other aircraft by altering its heading to the right, and no subsequent change in the relative positions of the two aircraft shall absolve the overtaking aircraft from this obligation until it is entirely past and clear.
- (8) When two or more heavier-than-air aircraft are approaching an aerodrome for the purpose of landing, aircraft at the higher level shall give way to aircraft at the lower level, but the latter shall not take advantage of this rule to cut in front of another which is in the final stages of an approach to land, or to overtake that aircraft, provided that—
 - (a) when an air traffic control unit has communicated to any aircraft an order of priority for landing, the aircraft shall approach to land in that order; and

- (b) when the pilot in command (PIC) of an aircraft is aware that another aircraft is making an emergency landing, the PIC shall give way to that aircraft, and notwithstanding that he or she may have received permission to land, shall not attempt to land until he or she has received further permission to do so.
- (9) A power-driven heavier-than-air aircraft shall give way to a glider.
- **16.** (1) This regulation shall apply to aeroplanes and Right of vehicles on the movement area of a land aerodrome.

way rules: ground operations

- (2) Notwithstanding any air traffic control clearances, it shall remain the duty of the pilot in command to take all possible measures to ensure that the aircraft does not collide with any other aircraft or with any vehicle.
- (3) Emergency vehicles proceeding to the assistance of aircraft in distress shall be afforded priority over all other surface movement traffic.
- (4) Aircraft and vehicles shall give way to aircraft which are taking off or landing.
- (5) Vehicles towing aircraft shall give way to aircraft which are landing, taking off or taxing.
- (6) Vehicles which are not towing aircraft shall give way to aircraft.
- (7) Vehicles shall give way to other vehicles towing aircraft
- (8) Subject to sub-regulation (4) and regulation 21(4), in case of danger of collision between two aircrafts—

- (a) when two aircraft are approaching head-on or approximately so, each aircraft shall stop or where practicable alter its course to the right so as to keep well clear;
- (b) when the two aircraft are on converging course, the one which has the other on its right shall give way to the other and shall avoid crossing ahead of the other unless passing well clear of it;
- (c) an aircraft which is being overtaken shall have the right-of-way, and the overtaking aircraft shall keep out of the way of the other aircraft by altering its course to the left until that other aircraft has been passed and is clear, notwithstanding any change in the relative position of the two aircraft;
- (d) an aircraft taxiing on the manoeuvring area of an aerodrome shall give way to aeroplanes taking off or about to take off.
- (9) Subject to sub-regulation (4)(b), a vehicle shall—
- (a) overtake another vehicle so that the other vehicle is on the left of the overtaking vehicle;
- (b) keep to the left when passing another vehicle which is approaching head-on or approximately so.

Right-ofway rules: water operations

- 17. (1) A person operating an aircraft on the water shall, in so far as possible, keep clear of all vessels and avoid impeding their navigation and shall give way to any vessel or other aircraft that is given the right-of-way by this regulation.
- (2) Where aircraft or an aircraft and a vessel, are on crossing courses, the aircraft or vessel to the other's right has the right-of-way.

- (3) Where aircraft or an aircraft and a vessel, are approaching head-on or nearly so, each shall alter its course to the right to keep well clear.
- (4) An aircraft or vessel that is being overtaken has the right-of-way and the one overtaking shall alter course to keep well clear.
- (5) When aircraft, or an aircraft and a vessel, approach so as to involve risk of collision, each aircraft or vessel shall proceed with careful regard to existing circumstances, including the limitations of the respective aircraft.
- 18. (1) For the purposes of this regulation, the following Lights to be terms shall have the following meanings—

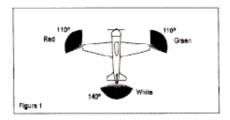
displayed by aircraft

(a) angles of coverage—

- (i) angle of coverage A is formed by two intersecting vertical planes making angles of 70 degrees to the right and 70 degrees to the left respectively, looking aft along the longitudinal axis to a vertical plane passing through the longitudinal axis;
- (ii) angle of coverage F is formed by two intersecting vertical planes making angles of 110 degrees to the right and 110 degrees to the left respectively, looking forward along the longitudinal axis to a vertical plane passing through the longitudinal axis;
- (iii) angle of coverage L is formed by two interesting vertical planes, one parallel to the longitudinal axis of the aeroplane, and the other 110 degrees to the left of the first, when looking forward along the longitudinal axis;

- (iv) angle of coverage R is formed by two intersecting vertical planes, one parallel to the longitudinal axis of the aeroplane, and the other 110 degrees to the right of the first, when looking forward along the longitudinal axis;
- (b) horizontal plane: the plane containing the longitudinal axis and perpendicular to the plane of symmetry of the aeroplane;
- (c) longitudinal axis of the aeroplane: a selected axis parallel to the direction of the flight at a normal cruising speed and passing through the centre of gravity of the aeroplane;
- (d) making way: an aeroplane on the surface of the water is "making way" when it is under way and has a velocity relative to the water;
- (e) under command: an aeroplane on the surface of the water is "under command" when it is able to execute manoeuvres as required by the Convention on the International Regulations for Prevention of Collisions at Sea, 1972 for the purpose of avoiding other vessels;
- (f) under way: an aeroplane on the surface of the water is "under way" when it is not aground or moored to the ground or to any fixed object on the land or in the water;
- (g) vertical planes: planes perpendicular to the horizontal plane;
- (h) visible: visible on a dark night with a clear atmosphere.

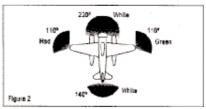
- (2) An aircraft when in flight shall be equipped with the following navigation lights as illustrated in Figure 1 here below—
 - (a) a red light projected above and below the horizontal plane through angle of coverage L;
 - (b) a green light projected above and below the horizontal plane through angle of coverage R;
 - (c) a white light projected above and below the horizontal plane rearward through angle of coverage A.




- (3) The following lights shall be displayed on the water in each of the following circumstances—
 - (a) when under way, appearing as steady unobstructed lights, as illustrated in figure 2—
 - (i) a red light projected above and below the horizontal through angle of coverage L;
 - (ii) a green light projected above and below the horizontal through angle of coverage R;
 - (iii) a white light projected above and below the horizontal through angle of coverage A; and
 - (iv) a white light projected through angle of coverage F.

Provided that—


- (aa) the lights described in (3) (a)(i), (ii) and (iii) shall be visible at a distance of at least 3.7Km (2NM); and
- (bb) the light described in (3)(a)(iv) should be visible at a distance of 9.3Km (5NM) when fitted to an aeroplane of 20 m or more in length or visible at a distance of 5.6 Km (3NM) when fitted to an aeroplane of less than 20 m in length.



- (b) when towing another vessel or aeroplane, appearing as steady unobstructed lights, as illustrated in figure 3—
 - (i) the lights described in (3)(a);
 - (ii) a second light having the same characteristics as the light described in (3)(a)(iv) and mounted in a vertical line at least 2 m above or below it; and
 - (iii) a yellow light having otherwise the same characteristics as the light described in (3) (a) (iii) and mounted in a vertical line at least 2 m above it.

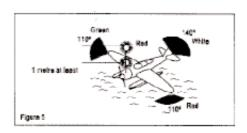


- (c) when being towed, appearing as steady unobstructed lights, the lights described in (3)(a)(i) to (iii);
- (d) when not under command and not making way, as illustrated in figure 4, two steady red lights placed where they can best be seen, one vertically over the other and not less than 1 m apart, and of such a character as to be visible all around the horizon at a distance of at least 3.7 Km (2NM);




(e) when making way but not under command, as illustrated in figure 5, the lights described in (3)(d) plus the lights described in (3)(a)(i) to (iii);

Provided that the display of lights prescribed in (3)(d) and (3)(e) shall be taken by other aircraft as signals that the aeroplane showing them is not under command and cannot therefore get out of the way and are not signals of aeroplanes in distress and requiring assistance;




(f) when at anchor—


(i) if less than 50 m in length, where it can best be seen, a steady white light, as illustrated in Figure 6, visible all around the horizon at a distance of at least 3.7 Km (2NM);

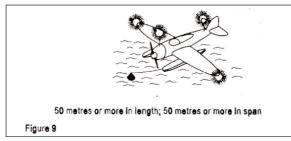


(ii) if 50 m or more in length, where they can best be seen, a steady white forward light and a steady white rear light, as illustrated in Figure 7, both visible all around the horizon at a distance of at least 5.6 Km (3NM);



(iii) if 50 m or more in span a steady white light on each side, as illustrated in Figures 8 and 9, to indicate the maximum span and visible, so far as practicable, all around the horizon at a distance of at least 1.9 Km (1 NM);





- (g) when aground, the lights prescribed in (3)(f) and in addition two steady red lights in vertical line, at least 1 m apart so placed as to be visible all around the horizon.
- 19. In the event of the failure of any light which is Failure of required by these Regulations to be displayed at night, if the light cannot be immediately repaired or replaced, the pilot in command shall not depart from the aerodrome and, if in flight, shall land as soon as in his or her opinion he or she can safely do so, unless authorised by the appropriate air traffic control unit to continue the flight.

lights by

20. (1) Except as provided by sub-regulation (5), a pilot in command (PIC) when operating an aircraft during the period from sunset to sunrise or any other period which may be prescribed by the Authority shall display—

Conditions for lights to be displayed by an aircraft

- (a) anti-collision lights intended to attract attention to the aircraft: and
- (b) navigation lights intended to indicate the relative path of the aircraft to an observer and other lights shall not be displayed if they are likely to be mistaken for these lights.
- (2) Except as provided by sub-regulation (5), from sunset to sunrise or during any other period prescribed by the Authority—
 - (a) all aircraft moving on the movement area of an aerodrome shall display navigation lights intended to indicate the relative path of the

- aircraft to an observer and other lights shall not be displayed if they are likely to be mistaken for these lights;
- (b) unless stationary and otherwise adequately illuminated, all aircraft on the movement area of an aerodrome shall display lights intended to indicate the extremities of their structure;
- (c) all aircraft operating on the movement area of an aerodrome shall display lights intended to attract attention to the aircraft; and
- (d) all aircraft on the movement area of an aerodrome whose engines are running shall display lights which indicate that fact.
- (3) Except as provided by sub-regulation (5), all aircraft in flight and fitted with anti-collision lights to meet the requirement of sub-regulation(1)(a) shall display such lights also outside the period specified in sub-regulation (1).
- (4) Except as provided by sub-regulation (5), all aircraft—
 - (a) operating on the movement area of an aerodrome and fitted with anti-collision lights to meet the requirement of sub-regulation (2)(c); or
 - (b) on the movement area of an aerodrome and fitted with lights to meet the requirement of sub-regulation (2)(d);

shall display such lights also outside the period specified in sub-regulation (2).

(5) A PIC shall be permitted to switch off or reduce the intensity of any flashing lights fitted to meet the requirements of sub-regulations (1), (2), (3) and (4) if they do or are likely to—

- (a) adversely affect the satisfactory performance of duties: or
- (b) subject an outside observer to harmful dazzle.
- **21.** (1) A person shall not, within Uganda—

Balloons. kites, airships, gliders and parascending parachutes

- (a) fly a captive balloon or kite at a height of more than 200 feet above the ground level or within 200 feet of any vessel, vehicle or structure;
- (b) fly a captive balloon within 3 nautical miles of an aerodrome:
- (c) fly a balloon exceeding 6 feet in any linear dimension at any stage of its flight, including any basket or other equipment attached to the balloon, in controlled airspace;
- (d) fly a kite within 3 nautical miles of an aerodrome;
- (e) moor an airship;
- (f) fly a free balloon at night; or
- (g) launch a glider or parascending parachute by winch and cable or by ground tow to a height of more than 60 metres above ground level;
- (h) without the permission in writing of the Authority, and in accordance with any conditions subject to which the permission may be granted.
- (2) A captive balloon when in flight shall not be left unattended unless it is fitted with a device which ensures automatic deflation if it breaks.
- 22. (1) A captive balloon or kite while flying at night at a Captive height exceeding 200 feet above the surface shall display lights as follows—

balloons and kites

- (a) a group of two steady lights consisting of a white light placed 12 feet above a red light, both being of at least 5 candelas and showing in all directions, the white light being placed not less than 15 feet or more than 30 feet below the basket, or if there is no basket, below the lowest part of the balloon or kite;
- (b) on the mooring cable, at intervals of not more than 1,000 feet measured from the group of lights referred to in paragraph (a), groups of two lights of the colour and power and in the relative positions specified in that paragraph, and if the lowest group of lights is obscured by cloud, an additional group below the cloud base;
- (c) on the surface, a group of 3 flashing lights arranged in a horizontal plane at the apexes of a triangle, approximately equilateral, each side of which measured at least 80 feet, one side of the triangle shall be approximately at right angles to the horizontal projection of the cable and shall be delimited by 2 red lights, the third light shall be a green light so placed that the triangle encloses the object on the surface to which the balloon or kite is moored.
- (2) A captive balloon while flying by day at a height exceeding 200 feet above the surface shall have attached to its mooring cable at intervals of not more than 600 feet measured from the basket, or, if there is no basket, from the lowest part of the balloon, tubular streamers not less than 16 inches in diameter and 6 feet in length and marked with alternate bands of red and white 20 inches wide.
- (3) A kite flown in the circumstances referred to in sub-regulation (2) shall have attached to its mooring cable either—

- (a) tubular streamers as specified in sub-regulation (2); or
- (b) at intervals of not more than 300 feet measured from the lowest part of the kite, not less than 30 streamers of 32 inches long and one foot wide at their widest part and marked with alternate bands of red and white 4 inches wide.
- **23.** (1) Except as provided in sub-regulation (2), an Airships airship while flying at night shall display the following steady lights—
 - (a) a white light of at least 5 candelas showing through angles of 110 degrees from dead ahead to each side in the horizontal plane;
 - (b) a green light of at least 5 candelas showing to the starboard side through an angle of 110 degrees from dead ahead in the horizontal plane;
 - (c) a red light of at least 5 candelas showing to the port side through an angle of 110 degrees from dead ahead in the horizontal plane; and
 - (d) a white light of at least 5 candelas showing through angles of 70 degrees from dead ahead astern to each side in the horizontal plane.
- (2) An airship while flying at night shall display, if it is not under command, or has its engines voluntarily stopped, or is being towed, the following steady lights—
 - (a) the white lights referred to in sub-regulations (1)(a) and (1)(d) of sub-regulation (1);
 - (b) two red lights, each of at least 5 candles and showing in all directions suspended below the control car so that one is at least 12feet above the other and at least 25 feet below the control car; and

(c) if an airship is making way but not otherwise, the green and red lights referred to in sub-regulation (1)(b) and (1)(c),

provided that an airship while picking up its moorings, notwithstanding that it is not under command, shall display only the lights specified in sub-regulation (1).

- (3) An airship, while moored within Uganda by night, shall display the following lights—
 - (a) when moored to a mooring mast, at or near the rear, a white light of at least 5 candelas showing in all directions; and
 - (b) a white light of at least 5 candelas showing through angles of 70 degrees from dead astern to each side in the horizontal plane.
- (4) An airship while flying by day, if it is not under command, or has its engines voluntarily stopped or is being towed, shall display two black balls suspended below the control car so that one is at least 12 feet above the other and at least 25 feet below the control car.
 - (5) For the purpose of this regulation—
 - (a) an airship is deemed not to be under command when it is unable to execute a manoeuvre which it may be required to execute by or under these Regulations;
 - (b) an airship is deemed to be making way when it is not moored and is in motion relative to the air.

24. (1) When operating by day, an aircraft fitted with an anti-collision light shall display such light in flight.

- (2) An aircraft shall display, when stationary on the apron by day or night with engines running, a red anticollision light when fitted.
- (3) When operating by night all aircraft shall display anti-collision lights, intended to attract attention to the aircraft.
- (4) When operating an anti-collision light, the lights shall be a flashing or rotating red light which shall show in all directions within 30 degrees above and 30 degrees below the horizontal plane of the aircraft.
- (5) In the event of a failure of anti-collision lights when flying by day, an aircraft may continue to fly provided that the lights are repaired at the earliest practicable opportunity.
- **25.** (1) A person shall not operate an aircraft in simulated instrument flight conditions unless-

Simulated instrument flight conditions

- (a) that aircraft has fully functioning dual controls;
- (b) a qualified pilot occupies a control seat to act as safety pilot for the person who is flying under simulated instrument conditions:
- (c) the safety pilot has adequate vision forward and to each side of the aircraft, or a competent observer in communication with the safety pilot shall occupy a position in the aircraft from which the observeris field of vision adequately supplements the vision of the safety pilot.
- (2) A person shall not engage in simulated instrument flight conditions during commercial air transport operations.
- 26. Within Uganda, an aircraft shall not carry out Practice instrument approach practices when flying in visual meteorological conditions unless—

instrument approaches.

- (a) the appropriate air traffic control unit has previously been informed that the flight is to be made for the purpose of instrument approach practice; and
- (b) if the flight is not being carried out in simulated instrument flight conditions, an observer approved by the Authority is carried in such a position in the aircraft that he or she has an adequate field of vision and can readily communicate with the pilot flying the aircraft.

Aerodromes not having air traffic control units

- 27. (1) A person shall not fly within a zone which the pilot in command (PIC) knows or ought reasonably to know to be the aerodrome traffic zone of an aerodrome which does not have an air traffic control unit, except for the purpose of taking off, landing or observing the signals in the signals area with a view to landing, and an aircraft flying within such a zone for the purpose of observing the signals shall remain clear of cloud and at least 500 feet above the level of the aerodrome.
- (2) The PIC flying in the zone referred to in sub-regulation (1) or moving on such an aerodrome shall—
 - (a) conform to the pattern of traffic formed by other aircraft, or keep clear of the airspace in which the pattern is formed;
 - (b) make all turns to the left unless ground signals indicate otherwise; and
 - (c) take off and land in the direction indicated by the ground signals or, if no such signals are displayed, into the wind, unless good aviation practice demands otherwise.
- (3) A person shall not land an aircraft on a runway at such an aerodrome unless the runway is clear of other aircraft.
- (4) Where takeoffs and landings are not confined to a runway—

- (a) an aircraft when landing shall leave clear on its left any aircraft which has already landed or is already landing or is about to take off, and if such aircraft is obliged to turn, it shall turn to the left after the PIC of the aircraft has satisfied himself or herself that such action will not interfere with other traffic movements; and
- (b) an aircraft about to take off shall take up position and manoeuvre in such a way as to leave clear on its left any aircraft which is already taking off or is about to take off.
- (5) An aircraft after landing shall move clear of the landing area in use as soon as it is possible to do so.
- 28. (1) A pilot in command (PIC) shall not fly the aircraft Aerodromes within a zone which the PIC knows or ought reasonably to know to be the aerodrome having an air traffic control (ATC) control units unit except for the purpose of taking off, landing or observing the signals area with a view to landing, unless the PIC has the permission of the appropriate ATC unit.

having air

- (2) The PIC flying in the aerodrome traffic zone of an aerodrome having an ATC unit or moving on the manoeuvring area of such an aerodrome shall—
 - (a) cause a continuous watch to be maintained on the appropriate radio frequency notified for ATC communications at the aerodrome, or if this is not possible, cause a watch to be kept for such instructions as may be issued by visual means;
 - (b) not taxi, take off or land except with the permission of the ATC unit; and
 - (c) comply with the provisions of regulation 21 as if the aerodrome did not have an ATC unit, unless

the PIC has the permission of the ATC unit at the aerodrome or has been instructed by such unit, to do otherwise.

Operations on or in the vicinity of a controlled aerodrome.

- **29.** (1) A person shall not operate an aircraft to, from, through or on an aerodrome having an operational control tower unless two-way communications are maintained between that person and the control tower.
- (2) When arriving at an aerodrome, a pilot in command (PIC) shall establish communications required by sub-regulation (1) on prior to 4 nautical miles from the aerodrome when operating from the surface up to and including 2,500 feet.
- (3) When departing from an aerodrome, a PIC shall establish communications with the control tower prior to taxi.
- (4) A person shall not, at any aerodrome with an operating control tower, operate an aircraft on a runway or taxiway or takeoff or land an aircraft, unless an appropriate clearance has been received from the air traffic control unit.
 - (5) A clearance to "taxi to"—
 - (a) the takeoff runway—
 - (i) is not a clearance to cross or taxi on to that runway; and
 - (ii) authorises the PIC to cross other runways during the taxi to the assigned runway;
 - (b) any other point on the aerodrome is a clearance to cross all runways that intersect the taxi route to the assigned point.
- (6) If the radio fails or two-way communication is lost, a PIC may continue a visual flight rules (VFR) flight operation and land if—

- (a) the weather conditions are at or above basic VFR minimums: and
- (b) clearance to land is received by light signals.
- (7) During instrument flight rules operations, the twoway communications failure procedures prescribed in regulation 58 shall apply.
- **30.** (1) A person shall not enter or drive a vehicle on the Access to manoeuvring area of an aerodrome without the permission of the aerodrome control tower in the case of a controlled aerodrome or in the in the case of an uncontrolled aerodrome, the person in charge of the aerodrome, and in accordance with any conditions subject to which that permission may have been granted.

movement manoeuvring

- (2) A person shall not move or move a vehicle on the manoeuvring area of an aerodrome having an air traffic control unit without the permission of that unit and in accordance with any conditions subject to which that permission may have been granted.
- (3) Any permission granted for the purpose of this regulation may be granted either in respect of persons or vehicles generally or in respect of any particular person or vehicle or any class of persons or vehicles.

Flight plans

31. (1) A pilot in command (PIC) shall, before Pre-flight commencing a flight, be familiar with all available action information appropriate to the intended operation.

- (2) Pre-flight action by a PIC, for a flight away from the vicinity of the place of departure and for every flight under the instrument flight rules shall include—
 - (a) a careful study of available current weather reports and forecasts taking into consideration fuel requirements; and

- (b) an alternative course of action if the flight cannot be completed as planned.
- (3) A PIC who is unable to communicate by radio with an air traffic control unit at the aerodrome of destination shall not begin a flight to an aerodrome within a control zone if the information which it is reasonably practicable for the PIC to obtain indicates that he or she will arrive at that aerodrome when the ground visibility is less than 8 kilometres or the cloud ceiling is less than 1,500 feet, unless the PIC has obtained from an ATC unit at that aerodrome permission to enter the aerodrome traffic zone.

Flight plan

32. Except as authorised by the Authority a person shall not commence a flight if he or she has not filed a flight plan.

Submission of a flight plan

- **33.** (1) Information relating to an intended flight or portion of a flight, to be provided to air traffic services (ATS) units, shall be in the form of a flight plan.
- (2) A pilot in command (PIC) shall, prior to operating one of the following, file a flight plan for—
 - (a) any flight or portion thereof, to be provided with air traffic control service;
 - (b) any IFR flight within advisory airspace;
 - (c) any flight within or into designated areas or along designated routes, when so required by the appropriate ATS authority to facilitate the provision of flight information, alerting and search and rescue services;
 - (d) any flight within or into designated areas or along designated routes, when so required by the appropriate ATS authority to facilitate coordination with appropriate military units or

- with ATC units in adjacent states in order to avoid the possible need for interception for the purpose of identification;
- (e) any flight across international borders; and
- (f) any flight departing from an aerodrome manned by the Authority.
- (3) A PIC shall submit a flight plan before departure to the appropriate ATS reporting office or during flight, transmit to the appropriate ATS unit, unless arrangements have been made for submission of a repetitive flight plan.
- (4) Unless otherwise prescribed by the Authority, a PIC shall submit a flight plan to the appropriate ATS unit—
 - (a) at least 60 minutes before departure and shall be valid for 60 minutes for instrument flight rules (IFR) flights or 120 minutes for visual flight rules (VFR) flights; or
 - (b) if submitted during flight, at a time which shall ensure its receipt by the appropriate ATC unit at least 10 minutes before the aircraft is estimated to reach the—
 - (i) intended point of entry into a control area or advisory airspace; or
 - (ii) point of crossing an airway or advisory route.
- (5) Where a through flight plan, containing such particulars as may be notified is submitted to and accepted by an ATS unit in respect of a flight through a number of intermediate aerodromes, this regulation shall be deemed to have been satisfied in respect of each sector of the flight.

- (6) An ATC unit may exempt the PIC from the requirements of this regulation in respect of an intended flight which is to be made in a notified local flying area and in which the aircraft will return to the aerodrome of departure without making an intermediate landing.
- (7) In order to comply with the IFR, before an aircraft either takes off from a point within any controlled airspace, or enters any controlled airspace, or in other circumstances prescribed for this purpose, the PIC shall cause a flight plan to be communicated to the appropriate ATC unit and shall obtain an ATC clearance based on such flight plan.
- (8) The PIC after he or she has flown in controlled airspace shall, unless he or she has requested the appropriate ATC unit to cancel the flight plan, forthwith inform that unit when the aircraft lands within or leaves that controlled airspace.

Contents of a flight plan

- **34.** (1) A person filing an instrument flight rules or visual flight rules flight plan shall include in the flight plan the following information—
 - (a) aircraft identification;
 - (b) flight rules and type of flight;
 - (c) number and type of aircraft and wake turbulence category;
 - (d) equipment;
 - (e) departure aerodrome;
 - (f) estimated off-block time;
 - (g) cruising speed;
 - (h) cruising level;
 - (i) route to be followed;

- (i) destination aerodrome and total estimated elapsed time:
- (k) alternate aerodrome;
- (1) fuel endurance;
- (m) total number of persons on board;
- (n) emergency and survival equipment; and
- (o) other information.
- (2) A flight plan, for whatever purpose it is submitted, shall contain information, as applicable—
 - (a) on relevant items up to and including an alternate aerodrome regarding the whole route or the portion thereof for which the flight plan is submitted: and
 - (b) on all other items when so prescribed by the Authority or when otherwise deemed necessary by the person submitting the flight plan.
- 35. (1) Where a change occurs to a flight plan submitted Changes to for an instrument flight rules flight or a visual flight rules plan. (VFR) flight operated as a controlled flight, the pilot in command (PIC) shall report that change as soon as practicable to the appropriate air traffic services (ATS) unit.

- (2) In the case of a VFR flight other than that operated as a controlled flight, the PIC shall report significant changes to a flight plan as soon as practicable to the appropriate ATS unit.
- (3) Any information submitted prior to departure regarding fuel endurance or total number of persons carried on board, if incorrect at the time of departure, constitutes a significant change to the flight plan and as such shall be reported.

Closing a flight plan.

- **36.** (1) A pilot in command (PIC) shall make a report of arrival in person or by radio or via data link to the appropriate air traffic services (ATS) unit at the earliest possible moment after landing at the destination aerodrome, unless air traffic control automatically closes the flight plan.
- (2) When a flight plan has been submitted only in respect of a portion of a flight, other than the remaining portion of a flight to destination, the PIC shall, when required, close it by an appropriate report to the relevant ATS unit.
- (3) When no air traffic services unit exists at the arrival aerodrome, the PIC shall contact the nearest ATS unit to close the flight plan immediately after landing and by the quickest means available.
- (4) When communication facilities at the arrival aerodrome are known to be inadequate and alternate arrangements for the handling of arrival reports on the ground are not available, the PIC shall immediately prior to landing, transmit to the appropriate ATS unit, a message comparable to an arrival report, where such a report is required.
- (5) The transmission referred to in sub-regulation (4) shall normally be made to the aeronautical station serving the ATS unit in charge of the flight information region in which the aircraft is operated.
- (6) A PIC shall include the following elements of information in his or her arrival reports—
 - (a) aircraft identification;
 - (b) departure aerodrome;
 - (c) destination aerodrome, in the case of a diversionary landing;
 - (d) arrival aerodrome; and
 - (e) time of arrival.

(7) The PIC of an aircraft who has caused notice of the aircraft's intended arrival at any aerodrome to be given to the ATS unit or other authority at that aerodrome shall ensure that the ATS unit or other authority at that aerodrome is informed as quickly as possible of any change of intended destination and any estimated delay in arrival of 45 minutes or more.

Signals

37. (1) Where a signal is given or displayed, or whenever Universal any marking specified in regulations 42 up to and including 44 is displayed by any person in an aircraft or at an aerodrome or at any other place which is being used by aircraft for landing or take-off, the signal shall, when given or displayed in Uganda, have the meaning assigned to it, and no other signals likely to be confused with them shall be used.

signals

- (2) Upon observing or receiving any of the signals specified in sub-regulation (1), a pilot in command shall take such action as may be required by the interpretation of the signal specified in these Regulations.
- (3) A signalman shall be responsible for providing standard marshalling signals to aircraft in a clear and precise manner using the signals shown in these Regulations.
- (4) A person shall not guide an aircraft unless trained, qualified and approved by the relevant appropriate authority to carry out the functions of a signalman.
- (5) The signalman shall wear a distinctive fluorescent identification vest to allow the flight crew to identify that he or she is the person responsible for the marshalling operation.
- (6) Daylight-fluorescent wands, table-tennis bats or gloves shall be used for all signaling by all participating ground staff during daylight hours, while illuminated wands shall be used at night or in low visibility.

(7) None of the provisions in these Regulations shall prevent the use by an aircraft in distress of any means at its disposal to attract attention and make known its position.

Distress signals

- **38.** The following signals, used either together or separately, mean that grave and imminent danger threatens, and immediate assistance is requested—
 - (a) a signal made by radiotelegraphy or by any other signalling method consisting of the group SOS (...———... in the Morse Code);
 - (b) a radiotelephony distress signal consisting of the spoken word MAYDAY;
 - (c) a distress message sent via data link which transmits the intent of the word MAYDAY;
 - (d) rockets or shells throwing red lights, fired one at a time at short intervals;
 - (e) a parachute flare showing a red light.

Urgency signals

- **39.** (1) The following signals, used either together or separately, mean that an aircraft wishes to give notice of difficulties which compel it to land without requiring immediate assistance—
 - (a) the repeated switching on and off of the landing lights; or
 - (b) the repeated switching on and off of the navigation lights in such manner as to be distinct from flashing navigation lights.
- (2) The following signals, used either together or separately, mean that an aircraft has a very urgent message to transmit concerning the safety of a ship, aircraft or other vehicle or of some person on board or within sight—

- (a) a signal made by radiotelegraphy or by any other signalling method consisting of the group XXX;
- (b) a signal sent by radiotelephony consisting of the spoken words PAN, PAN;
- (c) an urgency message sent via data link which transmits the intent of the words PAN, PAN.
- 40. (1) When intercepted by a military or government Aircraft aircraft, the PIC shall comply with, by interpreting and responding to visual signals as shown in Table 2.

interception interception signals

(2) The intercepting aircraft shall interpret visual signals from an intercepted aircraft as shown in Table 3.

Table 2 - SIGNALS INITIATED BY INTERCEPTING **AIRCRAFT**

Series	INTERCEPTING Aircraft Signals	Meaning	INTERCEPTED Aircraft Responds	Meaning
1	DAY or NIGHT—Rocking aircraft and flashing navigational lights at irregular intervals (and landing lights in the case of a helicopter) from a position slightly above and ahead of, and normally to the left of, the intercepted aircraft (or to the right if the intercepted aircraft is a helicopter) and, after acknowledgement, a slow level turn, normally to the left, (or to the right in the case of a helicopter) on the desired heading. Note 1. ? Meteorological conditions or terrain may require the intercepting aircraft to reverse the positions and direction of turn given above in Series 1. Note 2. ? If the intercepted aircraft is not able to keep pace with the intercepting aircraft, the latter is expected to fly a series of race-track patterns and to rock the aircraft each time it passes the intercepted aircraft.	You have be en intercepted. Follow me.	DAY or NIGHT - Rocking aircraft. F l a s h i n g n a v i g a t i o n a l lights at irregular intervals and following.	Understo od, will comply.

2	DAY or NIGHT ? An	You may	DAY or NIGHT -	Under-
2	abrupt break-away	proceed.	Rocking the aircraft.	stood.
	manoeuvre from the	proceed.	Rocking the anerart.	will
	intercepted aircraft			comply.
				compry.
	consisting of a climbing			
	turn of 90 degrees or more			
	without crossing the line			
	of flight of the intercepted			
	aircraft.			
3	DAY or NIGHT?	Land at	DAY or NIGHT - Lowering	Under-
	Lowering landing gear (if	this	landing gear (if fitted),	stood,
	fitted), showing steady	aerodrome.	showing steady landing	will
	landing lights and		lights and following the	comply.
	overflying runway in use		intercepting aircraft and, if,	
	or, if the intercepted		after overflying the runway	
	aircraft is a helicopter,		in use or helicopter landing	
	overflying the helicopter		area, landing is considered	
	landing area. In the case		safe, proceeding to land.	
	of helicopters, the			
	intercepting helicopter			
	makes a landing approach,			
	coming to hover near to			
	the landing area.			
Tab	le 3 - SIGNALS INITIATED	BY INTERO	CEPTED AIRCRAFT	
4	DAY or NIGHT? Raising	Aerodrome	DAY or NIGHT? If it is	Under-
١.	landing gear (if fitted) and	you have	desired that the intercepted	stood,
	flashing landing lights	designated	aircraft follow the	follow me.
	while passing over runway	is	intercepting aircraft to an	
	in use or helicopter landing	inadequate.	alternate aerodrome, the	
	area at a height exceeding	madequate.	intercepting aircraft raises	
	300 m (1,000 ft) but not		its landing gear (if fitted)	
	exceeding 600 m (2,000 ft)		and uses he Series 1 signals	
	(in the case of a helicopter,		prescribed for intercepting	
	at a height exceeding 50 m		aircraft.	
			anciait.	
	(170 ft) but not exceeding 100 m (330 ft) above the		If it is decided to release	
	` /			
	aerodrome level, and		the incepted aircraft, the	
	continuing to circle runway		inter-cepting aircraft uses	
	in use or helicopter landing		the Series 2 signals	
	area. If unable to flash		prescribed for intercepting	
	landing lights, flash any		aircraft.	
	other lights available.			

5	DAY or NIGHT? Regular	Cannot	DAY or NIGHT?	Under-
	switching on and off of all available lights but in such a manner as to be distinct from flashing lights.	comply	Use Series 2 signals prescribed for intercepting aircraft.	stood.
6	DAY or NIGHT? Irregular flashing of all available lights.	In distress	DAY or NIGHT? Use Series 2 signals prescribed for intercepting aircraft.	Under- stood.

41. A pilot in command shall take such remedial action as may be necessary, when by day or night, a series of projectiles is discharged from the ground at intervals of 10 seconds, each showing, on bursting, red and green lights or stars indicating to an unauthorised aircraft that it is flying in or about to enter a restricted, prohibited or danger area.

Visual signals to warn an unauthorised aircraft entering notified airspace

42. (1) Aerodrome controllers shall use and pilots shall obey the following lights and pyrotechnic signals shown in Table 4 here below and illustrated in Figure 10.

Signals for aerodrome traffic

- (2) Pilots shall acknowledge aerodrome controller signals as follows:
 - (a) when in flight—
 - (i) during the hours of daylight by rocking the aircraft's wings, except that this signal shall not be expected on the base and final legs of the approach;
 - (ii) during the hours of darkness by flashing on and off twice the aircraft's landing lights or, if not so equipped, by switching on and off twice its navigation lights.
 - (b) when on the ground—
 - (i) during the hours of daylight by moving the aircraft's ailerons or rudder:

- (ii) during the hours of darkness by flashing on and off twice the aircraft's landing lights or, if not so equipped, by switching on and off twice its navigation lights.
- (3) Aerodrome authorities shall use the visual ground signals as shown in figures 11 to 20 during the situations indicated therein.

TABLE 4 — LIGHT AND PYROTECHNIC SIGNALS FROM AERODROME CONTROL

Light		From Aerodrome control to		
		Aircraft in flight	Aircraft on the ground	
Directed towards air-craft concerned by	Steady green Steady red Series of green flashes Series of red flashes Series of white flashes	Cleared to land * Give way to other aircraft and continue circling Return for landing* A e r o d r o m e unsafe, do not land* Land at this aerodrome and proceed to apron* Notwithstanding any previous instructions, do not land for the time being	landing area in use Return to starting	
*Clearances to land and to taxi will be given in due course.				

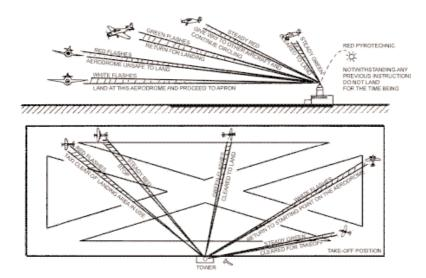


Figure 10: light and pyrotechnic signals from aerodrome control

(a) prohibition of landing - a horizontal red square panel with yellow diagonals, as shown in Figure 11 when displayed in a signal area indicates that landings are prohibited and that the prohibition is liable to be prolonged;



Figure 11

(b) need for special precautions while approaching or landing - a horizontal red square panel with one yellow diagonal, as shown in Figure 12 when displayed in a signal area indicates that owing to the bad state of the manoeuvring area, or for any other reason, special precautions must be observed in approaching to land or in landing;



Figure 12

- (c) use of runways and taxiways:
 - (i) a horizontal white dumb-bell, as shown in Figure 13 when displayed in a signal area indicates that aircraft are required to land, take off and taxi on runways and taxiways only;




Figure 13

(ii) the same horizontal white dumb-bell as in Figure 13 but with a black bar placed perpendicular to the shaft across each circular portion of the dumb-bell, as shown in Figure 14 when displayed in a signal area indicates that aircraft are required to land and take off on runways only, but other manoeuvres need not be confined to runways and taxiways;

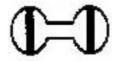


Figure 14

(d) closed runways or taxiways - crosses of a single contrasting colour, yellow or white, as shown in Figure 15, displayed horizontally on runways and taxiways or parts thereof indicate an area unfit for movement of aircraft:



Figure 15

- (e) directions for landing or take-off—
 - (i) a horizontal white or orange landing T, as shown in Figure 16, indicates the direction to be used by aircraft for landing and take-off, which shall be in a direction parallel to the shaft of the T towards the cross arm and when used at night, the landing T is either illuminated or outlined in white coloured lights.

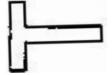


Figure 16

(ii) a set of two digits, as shown in Figure 17, displayed vertically at or near the aerodrome control tower indicates to aircraft on the manoeuvring area the direction for take-off, expressed in units of 10 degrees to the nearest 10 degrees of the magnetic compass;



Figure 17

(f) right-hand traffic - when displayed in a signal area, or horizontally at the end of the runway or strip in use, a right-hand arrow of conspicuous colour, as shown in Figure 18 indicates that turns are to be made to the right before landing and after take-off;

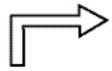


Figure 18

(g) air traffic services reporting office — the letter C displayed vertically in black against a yellow background, as shown in Figure 19 indicates the location of the air traffic control reporting office;



Figure 19

(h) glider flights in operation- a double white cross displayed horizontally, as shown in Figure 20 in the signal area indicates that the aerodrome is being used by gliders and that glider flights are being performed;



Figure 20

(i) helicopter operations — a white letter H displayed horizontally as shown in figure 21 indicates that helicopters shall take off and land within the designated area;



Figure 21

43. (1) The marshalling signals shown in figures 22 to 56 Marshalling below shall be used from a signalman to a pilot of an aircraft.

signals: signalman to a pilot

- (2) The signals are designed for use by the signalman, with hands illuminated as necessary to facilitate observation by the pilot, and facing the aircraft in a position—
 - (a) for fixed-wing aircraft, the signalman shall be positioned forward of the left-wing tip within view of the pilot; and
 - (b) for helicopters, where the signalman can best be seen by the pilot.
- (3) The meaning of the relevant signals remains the same if bats, illuminated wands or torchlights are held.
- (4) The aircraft engines are numbered, for the signalman facing the aircraft, from right to left (i.e. No. I engine being the port outer engine).

- (5) Signals marked with an asterisk are designed for use to hovering helicopters.
- (6) Prior to using the signals, as shown in Figures 22 to 56 the signalman shall ascertain that the area within which an aircraft is to be guided is clear of objects which the aircraft might otherwise strike.

Figure 22

Figure 22

1. Wingwalker/guide

Raise right hand above head level with wand pointing up; move left-hand wand pointing down toward body. Note.—This signal provides an indication by a person positioned at the aircraft wing tip, to the pilot/marshaller/ push-back operator, that the aircraft movement on/off a parking position would be unobstructed.



Figure 23

2. Identify gate

Raise fully extended arms straight above head with wands pointing up.



Figure 24

3. Proceed to next signalman or as directed by tower/ground control


Point both arms upward; move and extend arms outward to sides of body and point with wands to direction of next signalman or taxi area.



Figure 25

4. Straight ahead

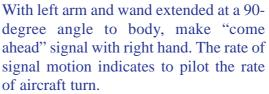
Bend extended arms at elbows and move wands up and down from chest height to head.



5 a). Turn left (from pilot's point of view)

With right arm and wand extended at a 90-degree angle to body, make "come ahead" signal with left hand. The rate of signal motion indicates to pilot the rate of aircraft turn.

5 b). Turn right (from pilot's point of view)





6 a). Normal stop

Fully extend arms and wands at a 90-degree angle to sides and slowly move to above head until wands cross.





Figure 29


6 b). Emergency stop

Abruptly extend arms and wands to top of head, crossing wands.



7 a). Set brakes

Raise hand just above shoulder height with open palm. Ensuring eye contact with flight crew, close hand into a fist. Do not move until receipt of "thumbs up" acknowledgement from flight crew.



7 b). Release brakes


Raise hand just above shoulder height with hand closed in a fist. Ensuring eye contact with flight crew, open palm. Do not move until receipt of "thumbs up" acknowledgement from flight crew.

8 a). Chocks inserted.

With arms and wands fully extended above head, move wands inward in a "jabbing" motion until wands touch. Ensure acknowledgement is received from flight crew.

8 b). Chocks removed

With arms and wands fully extended above head, move wands outward in a "jabbing" motion. Do not remove chocks until authorized by flight crew.




9. Start engine(s)

Raise right arm to head level with wand pointing up and start a circular motion with hand; at the same time, with left arm raised above head level, point to engine to be started.



10. Cut engines

Extend arm with wand forward of body at shoulder level; move hand and wand to top of left shoulder and draw wand to top of right shoulder in a slicing motion across throat.



11. Slow down.

Move extended arms downwards in a "patting" gesture, moving wands up and down from waist to knees.



12. Slow down engine(s) on indicated side.

With arms down and wands toward ground, wave either right or left wand up and down indicating engine(s) on left or right side respectively should be slowed down



Figure 37

13. Move back.

With arms in front of body at waist height, rotate arms in a forward motion. To stop rearward movement, use signal 6 a) or 6 b).



14 a). Turns while backing (for tail to starboard).

Point left arm with wand down and bring right arm from overhead vertical position to horizontal forward position, repeating right-arm movement.

Figure 39

Figure 40

14 b). Turns while backing (for tail to port).

Point right arm with wand down and bring left arm from overhead vertical position to horizontal forward position, repeating left-arm movement.



15. Affirmative/all clear

Raise right arm to head level with wand pointing up or display hand with "thumbs up"; left arm remains at side by knee. Note.— This signal is also used as a technical/servicing communication signal.



*16. Hover Fully.

extend arms and wands at a 90-degree angle to sides.



*17. Move upwards

Fully extend arms and wands at a 90degree angle to sides and, with palms turned up, move hands upwards. Speed of movement indicates rate of ascent.



*18. Move downwards

Fully extend arms and wands at a 90degree angle to sides and, with palms turned down, move hands downwards. Speed of movement indicates rate of descent.

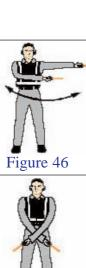


Figure 44

*19 a). Move horizontally left (from pilot's point of view)

Extend arm horizontally at a 90-degree angle to right side of body. Move other arm in same direction in a sweeping motion.





*19 b). Move horizontally right (from pilot's point of view)

Extend arm horizontally at a 90-degree angle to left side of body. Move other arm in same direction in a sweeping motion.

*20. Land



Cross arms with wands downwards and in front of body.

21. Fire

Move right-hand wand in a "fanning" motion from shoulder to knee, while at the same time pointing with left-hand wand to area of fire.

Figure 48



22. Hold position/stand by

Fully extend arms and wands downwards at a 45-degree angle to sides. Hold position until aircraft is clear for next manoeuvre.



Figure 50

23. Dispatch aircraft

Perform a standard salute with right hand and/or wand to dispatch the aircraft. Maintain eye contact with flight crew until aircraft has begun to taxi.



Figure 51

24. Do not touch controls (technical/servicing communication signal)

Extend right arm fully above head and close fist or hold wand in horizontal position; left arm remains at side by knee.



Figure 52

25. Connect ground power (technical/servicing communication signal)


Hold arms fully extended above head; open left hand horizontally and move finger tips of right hand into and touch open palm of left hand (forming a "T"). At night, illuminated wands can also be used to form the "T" above head.



Figure 53

26. Disconnect power (technical/servicing communication signal)

Hold arms fully extended above head with finger tips of right hand touching open horizontal palm of left hand (forming a "T"); then move right hand away from the left. Do not disconnect power until authorized by flight crew. At night, illuminated wands can also be used to form the "T" above head.



27. Negative (technical/servicing communication signal)

Hold right arm straight out at 90 degrees from shoulder and point wand down to ground or display hand with "thumbs down"; left hand remains at side by knee.



Figure 55

28. Establish communication via interphone (technical/servicing communication signal)

Extend both arms at 90 degrees from body and move hands to cup both ears.



Figure 56

Open/close stairs (technical/ servicing communication signal)

With right arm at side and left arm raised above head at a 45-degree angle, move right arm in a sweeping motion towards top of left shoulder.

Note.— *This signal is intended mainly* for aircraft with the set of integral stairs at the front.

44. A pilot shall use the signals shown in Table 5 when Marshalling communicating with a Signalman on the ground—

signals: pilot to a signalman

TABLE 5 — MARSHALLING SIGNALS PILOT TO GROUND SIGNALMAN

Description of Signal	Meaning of Signal
(a) Raise arm and hand with fingers extended horizontal in front of face, then clench fist	
(b) Raise arm with fist clenched horizontally in front of face, then extend fingers.	Brakes released.
(c) Arms extended palms facing outwards, move hands inwards to cross in front of face.	
(d) Hands crossed in front of face, palms facing outwards, move arms outwards.	Remove chocks.
(e) Raise the number of fingers on the hand indicating the number of the engine to be started. For this purpose the aircraft engines shall be numbered in relation to the marshaller facing the aircraft, from his right to his left, for example No. 1 engine shall be the port outer engine, number 2 engine shall be the port inner engine, number 3 engine shall be the starboard inner engine and number 4 engine shall be the starboard outer engine.	

Time

Time

- **45.** (1) A pilot in command (PIC) flying an aircraft shall use Co-ordinated Universal Time which shall be expressed in hours and minutes and, when required, seconds of the 24 hour day beginning at midnight.
- (2) A PIC shall obtain a time check prior to operating a controlled flight and at such other times during the flight as may be necessary, such time check shall be obtained from an air traffic services unit unless other arrangements have been made by the operator or by the Authority.
- (3) Wherever time is utilized in the application of data link communications, it shall be accurate to within one second of Co-ordinated Universal Time.

Air traffic control service

Air traffic control clearances.

- **46.** (1) A pilot in command (PIC) shall not commence a flight in an aircraft unless he or she has obtained an air traffic control (ATC) clearance prior to operating a controlled flight or a portion of a flight as a controlled flight.
- (2) A PIC shall request ATC clearance referred to in sub-regulation (1) through the submission of a flight plan to an ATC unit.
- (3) Where a PIC has requested a clearance involving priority, that PIC shall submit a report explaining the necessity for such priority, if requested by the appropriate ATC unit.
- (4) A person operating an aircraft on a controlled aerodrome shall not taxi on the manoeuvring area without clearance from the aerodrome control tower and shall comply with any instructions given by that unit.
- (5) The PIC of an aircraft shall fly in conformity with the ATC clearance issued for the flight as amended by any further instructions given by an ATC unit, and with the holding and instrument approach procedures, notified in relation to the aerodrome of destination, unless the PIC—

- (a) is able to fly in uninterrupted visual meteorological conditions for so long as he or she remains in controlled airspace; and
- (b) has informed the appropriate ATC unit of his or her intention to continue the flight in compliance with visual flight rules and has requested that unit to cancel his or her instrument flight rules flight plan,

provided that if an emergency arises which requires an immediate deviation from an ATC clearance, the PIC of the aircraft shall, as soon as possible, inform the appropriate ATC unit of the deviation.

47. (1) If prior to departure, a pilot in command Potential anticipates that depending on fuel endurance and subject to reclearance in flight, a decision may be taken to proceed to a revised destination aerodrome, he or she shall notify the appropriate air traffic control units by the insertion in the flight plan of information concerning the revised route (where known) and the revised destination.

reclearance

- (2) The intent of sub-regulation (1) is to facilitate a re-clearance to a revised destination, normally beyond the filed destination aerodrome.
- 48. (1) A pilot in command (PIC) shall, except as Adherence provided for in regulations 46 and 50, adhere to the current flight plan or the applicable portion of a current flight plan clearances submitted for a controlled flight unless a request for a change has been made and clearance obtained from the appropriate air traffic control (ATC) unit or unless an emergency situation arises which necessitates immediate action by the PIC, in which event as soon as circumstances permit, after such emergency authority is exercised, the appropriate ATC unit shall be notified of the action taken and that this action has been taken under emergency authority.

to air traffic control

- (2) Sub-regulation (1) does not prohibit a PIC from cancelling an instrument flight rules clearance when operating in visual meteorological conditions or cancelling a controlled flight clearance when operating in airspace that does not require controlled flight.
- (3) When operating in airspace requiring controlled flight, a PIC shall not operate contrary to ATC instructions, except in an emergency.
- (4) A PIC who deviates from an ATC clearance or instructions in an emergency, shall notify ATC of that deviation as soon as possible.

Route to be flown

- **49.** (1) Unless otherwise authorised or directed by the appropriate air traffic control (ATC) unit, a pilot in command (PIC) of a controlled flight shall, in so far as practicable—
 - (a) when on an established ATS route, operate along the defined centre line of that route; or
 - (b) when on any other route, operate directly between the navigation facilities or points defining that route.
- (2) A PIC shall notify the appropriate ATC unit of any deviation from the requirements in sub-regulation (1).
- (3) A PIC of a controlled flight operating along an air traffic services route defined by reference to very high frequency omnidirectional range shall change over for primary navigation guidance from the facility behind the aircraft to that ahead of it at or as close as operationally feasible to, the change-over point, where established.

Air traffic control clearance inadvertent changes **50.** (1) A pilot in command (PIC) of an aircraft shall take the following action in the event that a controlled flight inadvertently deviates from its current flight plan—

- (a) if the aircraft is off track, the PIC shall adjust the heading of the aircraft to regain track as soon as practicable;
- (b) the PIC shall inform the appropriate air traffic control (ATC) unit if the average true airspeed at cruising level between reporting points varies from that given in the flight plan or is expected to vary by plus or minus 5 per cent of the true airspeed; and
- (c) the PIC shall notify the appropriate ATC unit and give a revised estimated time given as soon as possible if the time estimate for the next applicable reporting point, flight information region boundary or destination aerodrome, whichever comes first, is found to be in error in excess of 3 minutes from that notified to ATC unit, or such other period of time as is prescribed by the appropriate air traffic services authority or on the basis of air navigation regional agreements.
- (2) In addition to sub-regulation (1), when an automatic dependent surveillance (ADS) agreement is in place, air traffic services unit shall be informed automatically via data link whenever changes occur beyond the threshold values stipulated by the ADS event contract.
- **51.** A pilot in command (PIC) requesting for air traffic control clearance changes shall include the following information in the request—

ATC clearance: intended changes

- (a) for change of cruising level—
 - (i) aircraft identification;
 - (ii) requested new cruising level and cruising speed at this level; and

- (iii) revised time estimates, when applicable, at subsequent flight information region boundaries;
- (b) for change of route—
 - (i) destination unchanged—
 - (aa) aircraft identification;
 - (bb) flight rules;
 - (cc) description of new route of flight including related flight plan data beginning with the position from which requested change of route is to commence;
 - (dd) revised time estimates; and
 - (ee) any other pertinent information;
 - (ii) destination changed—
 - (aa) aircraft identification;
 - (bb) flight rules;
 - (cc) description of revised route of flight to revised destination aerodrome including related flight plan data, beginning with the position from which requested change of route is to commence:
 - (dd) revised time estimate;
 - (ee) alternate aerodrome; and
 - (ff) any other pertinent information.

52. (1) A pilot of a controlled flight shall report to the appropriate air traffic control unit, as soon as possible—

- (a) the time and level of passing each designated compulsory reporting point, except that while the aircraft is under radar control, only the passing of those reporting points specifically requested by ATC need be reported, together with any other required information, unless exempted from this requirement by the appropriate air traffic control unit under conditions specified by the Authority;
- (b) any unforecasted weather conditions encountered; and
- (c) any other information relating to the safety of flight, such as hazardous weather or abnormal radio station indications.
- (2) A pilot of a controlled flight shall make position reports in relation to additional points when requested by the appropriate ATC unit.
- (3) In the absence of designated reporting points, a pilot of a controlled flight shall make position reports at intervals prescribed by the Authority or specified by the appropriate ATC unit.
- (4) A pilot in command of a controlled flight providing position information to the appropriate ATC unit via data link communications shall only provide voice position reports when requested.
- (5) A pilot of a controlled flight shall, except when landing at a controlled aerodrome, advise the appropriate ATC unit as soon as the flight ceases to be subject to ATC service.
- 53. A pilot of a visual flight rules (VFR) flight shall ATC comply with the provisions of regulations 46, 47, 48, 50, 51, for VFR 52 and 58 when—

clearances flights

- (a) operated within classes B, C and D airspace;
- (b) forming part of aerodrome traffic at controlled aerodromes; or
- (c) operated as special VFR.

VFR flight within designated areas **54.** A pilot in command operating a visual flight rules flight within or into areas or along routes, designated by the Authority in accordance with regulation 33(2)(c) or (d) shall maintain continuous air-ground voice communication watch on the appropriate communication channel of, and report its position as necessary to, the air traffic services unit providing flight information service.

Weather deterioration below visual meteorologi cal conditions

- **55.** A pilot in command of a visual flight rules (VFR) flight operated as a controlled flight shall, when it becomes evident that flight in visual meteorological conditions (VMC) in accordance with its current control flight plan will not be practicable—
 - (a) request an amended clearance enabling the aircraft to continue in VMC to its destination or to an alternative aerodrome, or to leave the airspace within which an ATC clearance is required;
 - (b) if no clearance can be obtained in accordance with paragraph (a), continue to operate in VMC and notify the appropriate ATC unit of the action being taken either to leave the airspace concerned or to land at the nearest suitable aerodrome;
 - (c) if operating within a control zone, request authorisation to operate as a special VFR; or
 - (d) request clearance to operate in instrument flight rules (IFR), if currently rated for IFR operations.

56. (1) A pilot in command (PIC) of an aircraft operated in controlled airspace under instrument flight rules (IFR) shall report as soon as practical to air traffic control (ATC) unit any malfunctions of navigational, approach or communication equipment occurring in flight.

Operation under IFR controlled airspace malfunction reports

- (2) In each report specified in sub-regulation (1), the PIC shall include—
 - (a) the aircraft identification;
 - (b) the equipment affected;
 - (c) the degree to which the capability of the pilot to operate under IFR in the air traffic control system is impaired; and
 - (d) the nature and extent of assistance desired from ATC unit
- 57. (1) A person operating an aircraft as a controlled Communica flight shall maintain a continuous air-ground voice communication watch on the appropriate radio frequency of, and establish two-way communication as required, with the appropriate air traffic control unit.

- (2) Automatic signalling devices may be used to satisfy the requirement to maintain a continuous listening watch, if authorised by the Authority.
- 58. (1) Where a pilot in command (PIC) has been unable Communicto establish contact with an aeronautical ground station in order to comply with regulation 57 the PIC shall attempt to to-ground establish communications with the appropriate air traffic control (ATC) unit using all other available means.

failure: air-

(2) Where an aircraft forms part of the aerodrome traffic at a controlled aerodrome, the PIC shall keep a watch for such instructions as may be issued by visual signals.

- (3) Where an aircraft is equipped with secondary surveillance radar (SSR) transponder, the PIC shall select Mode A, Code 7600.
- (4) Where a PIC is unable to establish communication in accordance with sub-regulation (1) and is in visual meteorological conditions, he or she shall—
 - (a) continue to fly in visual meteorological conditions, land at the nearest suitable aerodrome and report his or her arrival by the most expeditious means to the appropriate ATC unit;
 - (b) if considered advisable, complete an instrument flight rules (IFR) flight in accordance with subregulation (5).
- (5) If a PIC is unable to establish communication in accordance with sub-regulation (1) and is in instrument meteorological conditions or when the PIC of an IFR flight considers it inadvisable to complete the flight in accordance with sub-regulation (4)(a), the PIC shall—
 - (a) in airspace where radar is not used in the provision of ATC, maintain the last assigned speed and level, or minimum flight altitude if higher, for a period of 20 minutes following the PIC's failure to report the aircraft's position over a compulsory reporting point and thereafter adjust level and speed in accordance with the filed flight plan;
 - (b) in airspace where radar is used in the provision of air traffic control, maintain the last assigned speed and level, or minimum flight altitude if higher, for a period of 7 minutes following—
 - (i) the time the last assigned level or minimum flight altitude is reached; or

- (ii) the time the transponder is set to Code 7600; or
- (iii) the PIC's failure to report the aircraft's position over a compulsory reporting point; whichever is later and thereafter adjust level and speed in accordance with the filed flight plan;
 - (c) when being radar vectored or having been directed by ATC to proceed offset using area navigation (RNAV) without a specified limit, rejoin the current flight plan route no later than the next significant point, taking into consideration the applicable minimum flight altitude;
 - (d) proceed according to the current flight plan route to the appropriate designated navigation aid or fix serving the destination aerodrome and, when required to ensure compliance with paragraph (e), hold over this aid or fix until commencement of descent;
 - (e) commence descent from the navigation aid or fix specified in paragraph (d) at, or as close as possible to the expected approach time last received and acknowledged or, if no expected approach time has been received and acknowledged, at or as close as possible to the estimated time of arrival resulting from the current flight plan;
 - (f) complete a normal instrument approach procedure as specified for the designated navigation aid or fix; and
 - (g) land, if possible, within 30 minutes after the estimated time of arrival specified in paragraph (e) or the last acknowledged expected approach time, whichever is later.

- (h) if unable to land as specified in paragraph (g), the PIC shall not approach and land visually and shall leave the vicinity of the aerodrome and any associated controlled airspace at the specified altitude and on the specified route, and if no altitude or route is specified, the PIC shall fly at the last assigned altitude or minimum sector altitude, whichever is the higher, and avoid areas of dense traffic, then he or she shall either—
 - (i) fly to an area in which flight may be continued in visual meteorological conditions and land at a suitable aerodrome there or if this is not possible; or
 - (ii) select a suitable area in which to descend through cloud, fly visually to a suitable aerodrome and land as soon as practicable.

Communication failure: ground-to-air

- **59.** (1) Where an aeronautical station has been unable to establish contact with a pilot in command (PIC) after calls on the frequencies on which the PIC is believed to be listening, the station shall—
 - (a) request other aeronautical stations to render assistance by calling the PIC and relaying traffic information, if necessary;
 - (b) request PICs of other aircraft on the route to attempt to establish communication with the aircraft and relay traffic information, if necessary.
- (2) The provisions of sub-regulation (1) shall also be applied—
 - (a) on request of the air traffic services unit concerned;
 - (b) when an expected communication from a PIC has not been received within a time period such that the occurrence of a communication failure is suspected.

- (3) The time period referred to in sub-regulation (2)(b) shall be prescribed by the Authority.
- (4) Where the attempts specified in sub-regulation (1) fail, the aeronautical station shall transmit messages addressed to the PIC, other than messages containing air traffic control clearances, by blind transmission on the frequency on which the PIC is believed to be listening.

Unlawful interference and interception of aircraft

60. (1) A pilot in command (PIC) of an aircraft which is Unlawful being subjected to unlawful interference shall endeavour to notify the appropriate air traffic services (ATS) unit of this fact, any significant circumstances associated therewith and any deviation from the current flight plan necessitated by the circumstances, in order to enable the ATS unit to give priority to the aircraft and to minimize conflict with other aircraft.

interference

- (2) A PIC shall, when and if possible, operate the secondary surveillance radar (SSR) code 7500 to indicate that the aircraft is being subjected to unlawful interference or SSR code 7700 to indicate that it is threatened by grave and imminent danger and requires immediate assistance.
- (3) When an air traffic services unit knows or believes that an aircraft is being subjected to unlawful interference, no reference shall be made in ATS air-ground communications to the nature of the emergency unless it has first been referred to in communications from the aircraft involved and it is certain that such reference will not aggravate the situation.
 - **61.** (1) Interception of civil aircraft shall—

Interception of civil aircraft.

(a) be undertaken only as a last resort;

- (b) if undertaken, be limited to determining the identity of the aircraft, unless it is necessary to return the aircraft to its planned track, direct it beyond the boundaries of national airspace, guide it away from a prohibited, restricted or danger area or instruct it to effect a landing at a designated aerodrome;
- (c) not be undertaken for practice of interception of civil aircraft:
- (d) ensure that navigational guidance and related information will be given to an intercepted aircraft by radiotelephony, whenever radio contact can be established; and
- (e) ensure that, in the case where an intercepted civil aircraft is required to land in the territory overflown, the aerodrome designated for the landing is suitable for the safe landing of the aircraft type concerned.
- (2) A pilot in command (PIC) of an aircraft, when intercepted shall immediately—
 - (a) follow the instructions given by the intercepting aircraft, interpreting and responding to visual signals in accordance with the specifications in regulation 35;
 - (b) notify, if possible, the appropriate air traffic services unit (ATSU);
 - (c) attempt to establish radio communication with the intercepting aircraft or with the appropriate intercept control unit, by making a general call on the emergency frequency 121.5 MHz, giving the identity of the intercepted aircraft and the nature of the flight, and if no contact has been established and if practicable, repeating this call on the emergency frequency 243 MHz;

- (*d*) if equipped with SSR transponder, select Mode A, Code 7700, unless otherwise instructed by the appropriate ATSU.
- (3) If any instructions received by radio from any sources conflict with those given by the intercepting aircraft by visual signals, the PIC of the intercepted aircraft shall request immediate clarification while continuing to comply with the visual instructions given by the intercepting aircraft.
- (4) If any instructions received by radio from any sources conflict with those given by the intercepting aircraft by radio, the PIC of the intercepted aircraft shall request immediate clarification while continuing to comply with the radio instructions given by the intercepting aircraft.
- (5) In intercepting a civil aircraft, the intercepting aircraft shall take due account of the performance limitations of civil aircraft, the need to avoid flying in such proximity to the intercepted aircraft that a collision hazard may be created and the need to avoid crossing the intercepted aircraft's flight path or to perform any other manoeuvre in such a manner that the wake turbulence may be hazardous, particularly if the intercepted aircraft is a light aircraft.
- (6) A pilot of intercepting aircraft equipped with an SSR transponder shall suppress the transmission of pressure-altitude information (in Mode C replies or in the AC field of Mode S replies) within a range of at least 37 km (20 NM) of the aircraft being intercepted in order to prevent the airborne collision avoidance system (ACAS) in the intercepted aircraft from using resolution advisories in respect of the interceptor, while the ACAS traffic advisory information will remain available.
- (7) If radio contact is established during interception but communication in a common language is not possible, attempts shall be made to convey instructions, acknowledgement of instructions and essential information by using the phrases and pronunciations in Table 6 and transmitting each phrase twice.

Table 6 - PHRASES AND PRONUNCIATIONS USED DURING INTERCEPTION

Phrases for u aircraft	ise by INTERO	CEPTING	Phrases for use by INTERCEPTED aircraft			
Phrase	Pronunci- ation ¹	Meaning	Phrase	hrase Pronunci- Mea ation ¹		
CALL SIGN	KOL SA-IN	What is your call sign?	CALL SIGN (call sign) ²	KOL SA-IN (call sign)	My call sign is (call sign)	
FOLLOW	FOL-LO	Follow me	WILCO Will comply	VILL-KO	Understood	
DESCEND	DEE-SEND	Descend for landing	CAN NOT	KANN NOTT	Unable to comply	
YOU LAND	YOU LAAND	Land at this aerodrome	REPEAT	REE-PEET	Repeat your instruction	
PROCEED	PRO-SEED	You may proceed	AM LOST	AM LOSST	Position unknown	
			MAYDAY	MAYDAY	I am in distress	
			HIJACK ³	HI-JACK	I have been hijacked	
			LAND(place name)	LAAND (place name)	I request to land at (place name)	
			DESCEND	DEE-SEND	I require descent	

^{1.} In the second column, syllables to be emphasized are underlined.

^{2.} The call sign required to be given is that used in radiotelephony communications with air traffic services units and corresponding to the aircraft identification in the flight plan.

^{3.} Circumstances may not always permit, nor make desirable, the use of the phrase "HIJACK".

Miscellaneous

62. A pilot in command shall, on meeting with hazardous Reporting conditions in the course of a flight, or as soon as possible thereafter, send to the appropriate air traffic services unit by the quickest means available information containing such particulars of the hazardous conditions as may be pertinent to the safety of other aircraft.

hazardous conditions

63. A person operating an aircraft registered in Uganda Altimeter shall set the aircraft altimeters to maintain the cruising altitude for flight level reference in accordance with the procedure notified by—

settings

- (a) the State where the aircraft may be; or
- (b) the Aeronautical Information Publication.
- 64. ATS airspaces classification in Uganda is shown in Classificthe aeronautical information publication (AIP) and classified and designated in accordance with Table 7.

airspace

TABLE 7 - CLASSIFICATION OF AIR TRAFFIC SERVICES AIRSPACES

Class	Type of Flight	Separation provided	Service provided	Speed limitation*	Radio communication requirement	Subject to an ATC clearance
A	IFR only	All aircraft	Air traffic control service	Not applicable	Continuous two-way	Yes
В	IFR	All Aircraft	Air traffic control service	Not applicable	Continuous two-way	Yes
В	VFR	All Aircraft	Air traffic control service	Not applicable	Continuous two-way	Yes
	IFR	IFR from IFR IFR from VFR	Air traffic control service	Not applicable	Continuous two-way	Yes
С	VFR	VFR form IFR	Air traffic control service for separation from IFR; VFR/VFR traffic information (and traffic avoidance advice on request)	250 kt IAS below 3.050m (10.000ft)	Continuous two-way	Yes
D	IFR	IFR from IFR	Air traffic control service, traffic information about VFR flights (and traffic avoidance advice on request)	3 050m (10 000ft)	Continuous two-way	Yes
	VFR	Nil	IFR/VFR and VFR/IFR traffic information (and traffic avoidance advice on request)	250 kt IAS below 3 050m (10 000ft) AMSL	Continuous two-way	Yes
Е	IFR	IFR from IFR	Air traffic control service and, as far as practical, traffic, information about VFR flights		Continuous two-way	Yes
E	VFR	Nil	Traffic information as far as practical	250 kt IAS below 3 050m (10 000ft) AMSL	No	No

Class	Type of Flight	Separation provided	Service provided	Speed limitation*	Radio communication requirement	Subject to an ATC clearance
F	IFR	IFR from IFR as far as practical	Air traffic advisory service, flight information service	Not applicable250 kt IAS below 3 050m (10 000ft) AMSL	Continuous two-way	No
	VFR	Nil	Flight information service	250 kt IAS below 3 050m (10 000ft) AMSL	No	No
G	IFR	Nil	Flight information service	250 kt IAS below 3 050m (10 000ft) AMSL	Continuous two-way	No
9	IFR	Nil	Flight information service	250 kt IAS below 3 050m (10 000ft) AMSL	No	No
* W	hen the flight of	the transition altitude	e is lower than 3 050 m (10 000 ft) A	MSL, FL 100 should	d be used in lieu of 10 000 ft.	

Authority of PIC of an aircraft

65. The pilot in command shall have final authority as to the disposition of the aircraft while in command.

Weather limitations for visual flight rules flights **66.** A person shall not commence a flight to be conducted in accordance with visual flight rules (VFR) unless available current meteorological reports or a combination of current reports and forecasts, indicate that the meteorological conditions along the route or that part of the route to be flown under VFR, shall, at the appropriate time, allow VFR operations.

Flight in class A airspace

67. In relation to flights in visual meteorological conditions in class A airspace the pilot in command shall comply with regulations 42 and 48 as if the flights were instrument flight rules flights but shall not elect to continue the flight in compliance with the visual flight rules for the purposes of regulation 42.

Coordination of activities potentially hazardous to civil aircraft

- **68.** (1) A person shall not carry out activities potentially hazardous to aircraft whether flying over Uganda or over the territorial waters of Uganda without approval from the Authority.
- (2) Notwithstanding the generalities of sub-regulation (1)—

- (a) a person shall not intentionally project or cause to be projected a laser beam or other directed high intensity light at an aircraft in such a manner as to create a hazard to aviation safety, damage to the aircraft or injury to its crew or passengers;
- (b) a person using or planning to use lasers or other directed high-intensity lights outdoors in such a manner that the laser beam or other light beam may enter navigable airspace with sufficient power to cause an aviation hazard shall provide written notification to the competent authority;
- (c) a pilot in command (PIC) shall not deliberately operate an aircraft into a laser beam or other directed high-intensity light unless flight safety is ensured; this may require mutual agreement by the operator of the laser emitter or light source, the PIC and the competent authority.
- (3) A person shall not release into the atmosphere any radio active material or toxic chemicals which could affect the safety of aircraft operating within the Ugandan airspace.

PART III—VISUAL FLIGHT RULES

69. Except when operating a special visual flight rules (VFR) flight, a person shall conduct a VFR flight so that the aircraft is flown in conditions of visibility and distance from clouds equal to or greater than those specified in Table 8.

Visual meteorological conditions.

TABLE 8 — VISUAL METEOROLOGICAL CONDITIONS VISIBILITY AND DISTANCE FROM CLOUD MINIMA

Altitude band	Airspace class	Flight visibility	Distance from cloud
At and above 3 050 m (10 000 ft) AMSL	A*BCDEFG	8 km	1,500 m horizontally 300 m (1,000 ft) vertically
Below 3050 m (10000 ft) AMSL and above 900 m (3 000 ft) AMSL, or above 300 m (1 000 ft) above terrain, whichever is the higher	A*BCDEFG	5 km	1,500 m horizontally 300 m (1,000 ft) vertically
At and below 900 m (3 000 ft) AMSL, or 300 m (1 000 ft) above terrain, whichever is the higher	A*B C D E	5 km	1,500 m horizontally 300 m (1,000 ft) vertically
	F G	5 km	Clear of cloud and with the surface in sight

* The VMC minima in Class A airspace are included for guidance to pilots and do not imply acceptance of VFR flights in Class A airspace.

Visual flight rules within a control zone

- **70.** A pilot in command of a visual flight rules flight shall not take off or land at an aerodrome within a control zone, or enter the aerodrome traffic zone or traffic pattern when-
 - (a) the ceiling is less than 450 m (1,500 ft); or
 - (b) the ground visibility is less than 5 km except when a clearance is obtained from an air traffic control unit.

Minimum safe visual flight rules altitudes **71.** (1) Except when necessary for take-off or landing, or except by permission from the Authority, a visual flight rules (VFR) flight shall not be flown—

- (a) over congested areas of cities, towns or settlements or over an open-air assembly of persons at a height less than 1,000 feet above the highest obstacle within a radius of 600 metres from the aircraft:
- (b) elsewhere than specified in paragraph (a), at a height less than 500 feet above the ground or water.
- 72. (1) Subject to regulation 67, a person shall fly an Choice of aircraft in accordance with visual flight rules (VFR) or instrument flight rules (IFR), provided that—

visual flight rules or instrument flight rules

- (a) in Uganda, an aircraft flying at night shall be flown in accordance with the IFR or in a control zone, in accordance with the IFR or the provisions of the proviso to paragraph (b) of regulation 73;
- (b) irrespective of meteorological conditions, the pilot in command shall, when operating within the Nairobi Flight Information Region at or above flight level 150 and within airways irrespective of flight level, fly in accordance with IFR.
- (2) Unless authorised by an appropriate air traffic services authority, a person shall not operate an aircraft in VFR—
 - (a) above flight level 145; or
 - (b) at supersonic or transonic speeds.

73. A pilot in command flying an aircraft—

(a) outside controlled airspace shall remain at least 1,500 m horizontally and 1,000 feet vertically away from cloud and in a flight visibility of at least 8 km,

Visual flight rules outside and within controlled airspace

provided that below 1,000 feet above ground or water, this sub-regulation shall be deemed to be complied with if the aircraft is flown clear of cloud and in sight of the surface in a flight visibility of not less than 1.5 km;

(b) within controlled airspace shall remain at least 1,500m horizontally and 1,000 feet vertically away from cloud and in a flight visibility of at least 8 km—

provided that in a control zone, in the case of a special visual flight rules flight, the aircraft shall remain clear of cloud and in sight of the ground or water and shall be flown in accordance with any instructions given by the appropriate air traffic control unit.

Changing from visual flight rules to instrument flight rules

- **74.** A pilot in command operating in visual flight rules who wishes to change to instrument flight rules (IFR) shall—
 - (a) if a flight plan was submitted, communicate the necessary changes to be effected to the current flight plan; or
 - (b) when so required by regulation 33 submit a flight plan to the appropriate air traffic control unit and obtain a clearance prior to proceeding IFR when in controlled airspace.

PART IV—INSTRUMENT FLIGHT RULES

Aircraft equipment.

75. A pilot in command shall ensure an aircraft is equipped with suitable instruments and with navigation equipment appropriate to the route to be flown.

Instrument flight rules flights in controlled airspace **76.** A pilot in command of an aircraft operating an instrument flight rules (IFR) flight in controlled airspace shall—

- (a) be flown at a cruising level, or if authorized to employ cruise climb techniques between two levels or above a level, selected from—
 - (i) Table 9 in areas where, on the basis of regional air navigation agreements and in accordance with conditions specified therein, a vertical separation minimum of 1000 ft is applied between flight level 290 and flight level 410 inclusive;
 - (ii) Table 1 in other areas;
 - (iii) a modified table of cruising levels, when so prescribed in accordance with Table 9 for flight above FL410,

except that the correlation of levels to track prescribed therein shall not apply whenever otherwise indicated in air traffic control clearances or specified by the Authority in the Aeronautical Information Publication; and

(b) comply with the provisions of regulations 46, 47, 48, 50, 51, 52 and 57.

TABLE 9 - TABLES OF CRUISING LEVELS —REDUCED VERTICAL SEPARATION MINIMA AIRSPACE

a) in areas where, on the basis of regional air navigation agreements and in accordance with conditions specified therein a vertical separation minimum (VSM) of 300 m (1 000ft) is applied between FL 290 and FL 410 inclusive:*

					TRA	CK**					
F	From 000 Degrees to 179 Degrees***						From 18	30 Degree	s to 359	Degrees	
Ι	IFR Flights VFR Flights				I	IFR Flights			VFR Flights		
				Altitude			Altitude	e		Altitude	
FL	FL Meters Feet			Meters	Feet	FL	Meters	Feet	FL	Meters	Feet
-90		_	_	_	_	0			_	_	_
10	300	1 000	_	_	_	20	600	2 000	_	_	_
30	900	3 000	35	1 050	3 500	40	1 200	4 000	45	1 350	4 500
50	1 500	5 000	55	1 700	5 500	60	1 850	6 000	65	2 000	6 500
70	2 150	7 000	75	2 300	7 500	80	2 450	8 000	85	2 600	8 500
90	2 750	9 000	95	2 900	9 500	100	3 050	10 000	105	3 200	10 500
110	3 350	11 000	115	3 500	11 500	120	3 650	12 000	125	3 800	12 500
130	3 950	13 000	135	4 100	13 500	140	4 250	14 000	145	4 400	14 500
150	4 550	15 000	155	4 700	15 500	160	4 900	16 000	165	5 050	16 500
170	5 200	17 000	175	5 300	17 500	180	5 500	18 000	185	5 650	18 500
190	5 800	19 000	195	5 950	19 500	200	6 100	20 000	205	6 250	20 500
210	6 400	21 000	215	6 550	21 500	220	6 700	22 000	225	6 850	22 500
230	7 000	23 000	235	7 150	23 500	240	7 300	24 000	245	7 450	24 500
250	7 600	25 000	255	7 750	25500	260	7 900	26 000	265	8 100	26 500
270	8 250	27 000	275	8 400	27 500	280	8 550	28 000	285	8 700	28 500
290	8 850	29 000				300	9 150	30 000			
310	9 450	31 000				320	9 750	32 000			
330	10 050	33 000				340	10 350	34 000			
	10 050	35 000				360	10 550				
350 370	11 300	37 000				380	11 600	36 000 38 000			
390	11 900	39 000				400	12 200	40 000			
390	11 900	39 000				400	12 200	40 000			
410	12 500	41 000				430	13 100	43 000			
430	13 700	45 000				470	14 350	47 000			
490	14 950	49 000				510	15 550	51 000			
etc	etc	etc				etc	etc	etc			

^{*} Except when on the basis of regional air navigation agreements, a modified table of cruising levels based on a nominal vertical separation minimum of 300 m (1 000ft) is prescribed for use, under specified conditions, by aircraft operating above FL 410 within designated portions of the airspace

^{**} Magnetic track or in polar areas at latitudes higher than 70 degrees and within such extensions to those areas as may be prescribed by the appropriate ATS authorities, grid tracks as determined by a network of lines parallel to the Greenwich Meridian superimposed on a polar stereographic chart in which the direction towards the North Pole is employed as the Grid North.

^{***} Except where, on the basis of regional air navigation agreements, from 090 to 269 degrees and from 270 to 089 degrees is prescribed to accommodate predominant traffic directions and appropriate transition procedures to be associated therewith are specified.

77. A pilot in command operating an instrument flight rules flight outside a controlled airspace—

Instrument flight rules flights outside controlled airspace.

- (a) shall fly at a cruising level selected from Table 1, except when otherwise specified by the Authority for flight at or below1,000 ft above mean sea level;
- (b) but within or into areas or along routes specified in regulation 33 (2)(c) or (d) shall maintain an air-ground voice communication watch on the appropriate communication channel and establish two-way communication, as necessary with air traffic services unit providing flight information services;
- (c) shall report position as specified in regulation 53 for controlled flights.
- **78.** (1) Except when necessary for take off or landing, an instrument flight rules (IFR) flight shall be flown at a level which is not below the minimum flight altitude established by the Authority of the State whose territory is overflown or where no such minimum has been established—

Minimum flight altitudes for Instrument flight rules operations.

- (a) for flights over high terrain or in mountainous areas, at a level which is at least 600 m (2,000 ft) above the highest obstacle located within 8 km of the estimated position of the aircraft; and
- (b) elsewhere than as specified in subparagraph (i), at a level which is at least 300 m (1,000 ft) above the highest obstacle located within 8 kilometres of the estimated position of the aircraft.
- (2) If unable to communicate with air traffic control and there is need to climb to clear an obstacle to determine climb for obstacle clearance, a pilot shall climb to a higher minimum IFR altitude immediately after passing the point beyond which that minimum altitude applies.

Change from instrument flight rules flight to visual flight rules flight

- **79.** (1) A pilot electing to change from instrument flight rules (IFR) flight to visual flight rules flight shall notify the appropriate air traffic control unit specifically that the IFR flight is cancelled and then communicate the changes to be made to the pilot's current flight plan.
- (2) Where a pilot operating under IFR is flying in or encounters visual meteorological conditions (VMC), the pilot shall not cancel the IFR flight unless it is anticipated and intended, that the flight shall be continued for a reasonable period of time in uninterrupted VMC.

PART V—GENERAL

Problematic use of psychoactive substances

- **80.** (1) A person whose function is critical to the safety of aviation (safety-sensitive personnel) shall not undertake that function while under the influence of any psychoactive substance, by reason of which human performance is impaired.
- (2) A person referred to in sub-regulation (1) shall not engage in any kind of problematic use of substances.

Reports of violation.

- **81.** (1) A person who knows of a violation of the Civil Aviation Authority Act or any rule, regulation or order issued under the Act, shall report it to the Authority.
- (2) The Authority will determine the nature and type of any additional investigation or enforcement action that need to be taken.

Enforcement of directions **82.** A person who fails to comply with any direction given to him or her by the Authority or by any authorised person under any provision of these Regulations shall be deemed for the purposes of these Regulations to have contravened that provision.

83. Except where the context otherwise requires, the Extraprovisions of these Regulations—

territorial application Regulations

- (a) in so far as they apply, whether by express reference or otherwise, to aircraft registered in Uganda, shall apply to such aircraft wherever they may be;
- (b) in so far as they apply, whether by express reference or otherwise, to other aircraft, shall apply to such aircraft when they are within Uganda;
- (c) in so far as they prohibit, require or regulate, whether by express reference or otherwise, the doing of anything by any person in or by any of the crew of, any aircraft registered in Uganda. shall apply to such persons and crew, wherever they may be; and
- (d) in so far as they prohibit, require or regulate, whether by express reference or otherwise, the doing of anything in relation to any aircraft registered in Uganda by other persons shall, where such persons are citizens of Uganda, apply to them wherever they may be.

PART VI—OFFENCES AND PENALTIES

84. A person who contravenes any provision of these contraven-Regulations may have his or her licence, certificate, approval, authorisation, exemption or other document revoked or suspended.

tion of Regulations

85. (1) If any provision of these Regulations, orders, Offences notices or proclamations made thereunder is contravened in relation to an aircraft, the operator of that aircraft and the pilot in command, if the operator or the pilot in command is not the person who contravened that provision shall, without

penalties.

prejudice to the liability of any other person under these Regulations for that contravention, be deemed to have contravened that provision unless he or she proves that the contravention occurred without his or her consent or connivance and that all due diligence was exercised to prevent the contravention.

- (2) A person who contravenes any provision specified as an "A" provision in the First Schedule to these Regulations commits an offence and is liable on conviction a fine not exceeding one million shillings for each offence or to imprisonment for a term not exceeding one year or to both.
- (3) A person who contravenes any provision specified as a "B" provision in the First Schedule to these Regulations commits an offence and is liable to a fine not exceeding two million shillings for each offence or to imprisonment for a term not exceeding three years or to both.
- (4) A person who contravenes any provision of these Regulations not being a provision referred to in the First Schedule to these Regulations, commits an offence and is liable to a fine not exceeding two million shillings and in the case of a second or subsequent conviction for the like offence to a fine not exceeding four million shillings.

PART VII—TRANSITION AND SAVINGS

Transition and savings

86. A valid licence, certificate, permit or authorisation issued or granted by the Authority before the commencement of these Regulations shall remain operational until it expires or is revoked, annulled or replaced.

PENALTIES

5. Low flying. 6. Formation flights. 7. Unmanned free balloons. 8. Acrobatic flight. 10. Prohibited areas and restricted areas. 11. Flights over game parks, game reserves and national parks. 13. Dropping, spraying, towing and parachute descents 14. Proximity to other aircraft. 16. Right of way: ground rules	A A A A A A
7. Unmanned free balloons. 8. Acrobatic flight. 10. Prohibited areas and restricted areas. 11. Flights over game parks, game reserves and national parks. 13. Dropping, spraying, towing and parachute descents 14. Proximity to other aircraft.	A A A A A
8. Acrobatic flight. 10. Prohibited areas and restricted areas. 11. Flights over game parks, game reserves and national parks. 13. Dropping, spraying, towing and parachute descents 14. Proximity to other aircraft.	A A A A
 Prohibited areas and restricted areas. Flights over game parks, game reserves and national parks. Dropping, spraying, towing and parachute descents Proximity to other aircraft. 	A A A A
 Flights over game parks, game reserves and national parks. Dropping, spraying, towing and parachute descents Proximity to other aircraft. 	A A A
13. Dropping, spraying, towing and parachute descents14. Proximity to other aircraft.	A A
14. Proximity to other aircraft.	A
16. Right of way: ground rules	Λ
	A
17. Right-of-way rules: water operations.	A
21. Balloons, kites, airships, gliders and parascending parachutes.	A
22. Captive balloons and kites.	A
23. Airships.	A
24. Anti Collision Light.	A
25. Simulated instrument flight conditions.	A
26. Practice instrument approaches.	A
27. Aerodromes not having air traffic control units.	A
28. Aerodromes having Air Traffic Control Units.	A
29. Operations on or in the vicinity of a controlled aerodrome.	A
30. Access to and Movement in the Manoeuvring Area.	A
32. Flight plan.	A
36. Closing a flight plan.	A
37. Universal aviation signals.	A
40. Aircraft interception and interception signals.	A
42. Signals for aerodrome traffic.	A
46. Air Traffic Control clearances.	A
48. Adherence to air traffic control clearances.	A
77. IFR flights outside controlled airspace.	A
78. Minimum flight altitudes for IFR operations.	A
79. Change from IFR flight to VFR flight.	A
80. Problematic use of psychoactive substances.	В

Cross References

- 1. The Civil Aviation (Operation of Aircraft) Regulations, 2006. S.I. No. 54 of 2006.
- 2. The Civil Aviation (Aerial Work) Regulations, 2006. S.I. No. 57 of 2006.

JOHN NASASIRA, Minister of Works and Transport.